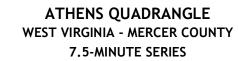
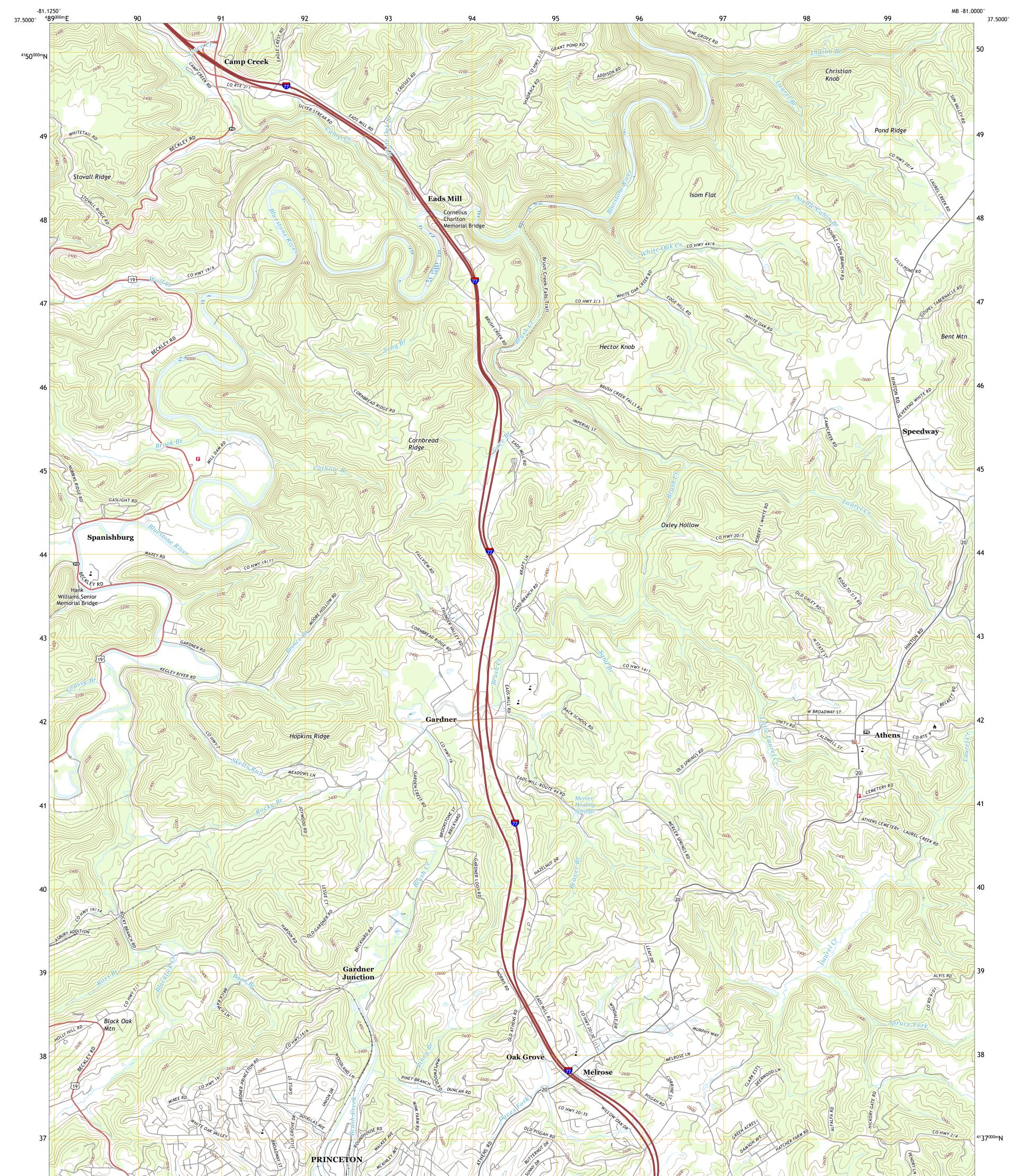


U.S. DEPARTMENT OF THE INTERIOR U.S. GEOLOGICAL SURVEY



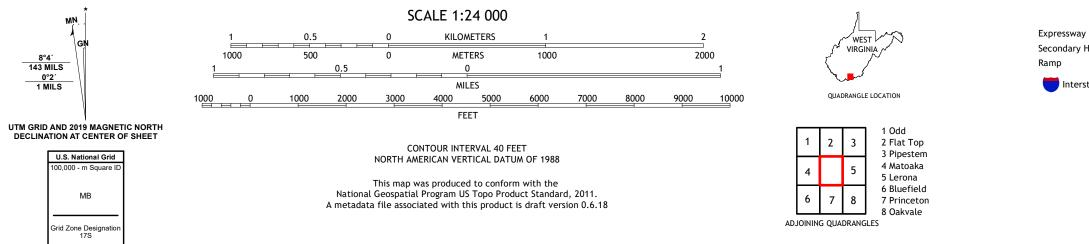






Produced by the United States Geological Survey North American Datum of 1983 (NAD83) World Geodetic System of 1984 (WGS84). Projection and 1 000-meter grid:Universal Transverse Mercator, Zone 17S This map is not a legal document. Boundaries may be generalized for this map scale. Private lands within government reservations may not be shown. Obtain permission before entering private lands.

Imagery.......NAIP, September 2016 - October 2016Roads.U.S.CensusBureau,Aumes........GNIS, 1980 - 2019Hydrography....National Hydrography Dataset, 2002 - 2018Contours.......National Elevation Dataset, 2005 - 2018Boundaries......Multiple sources; see metadata file 2017 - 2018Wetlands.......FWSNationalWetlandsInventory1986







NSN. 7 6 4 3 0 1 6 4 0 3 9 9 2 NGA REF NO. US GS X 2 4 K 1 7 5 2