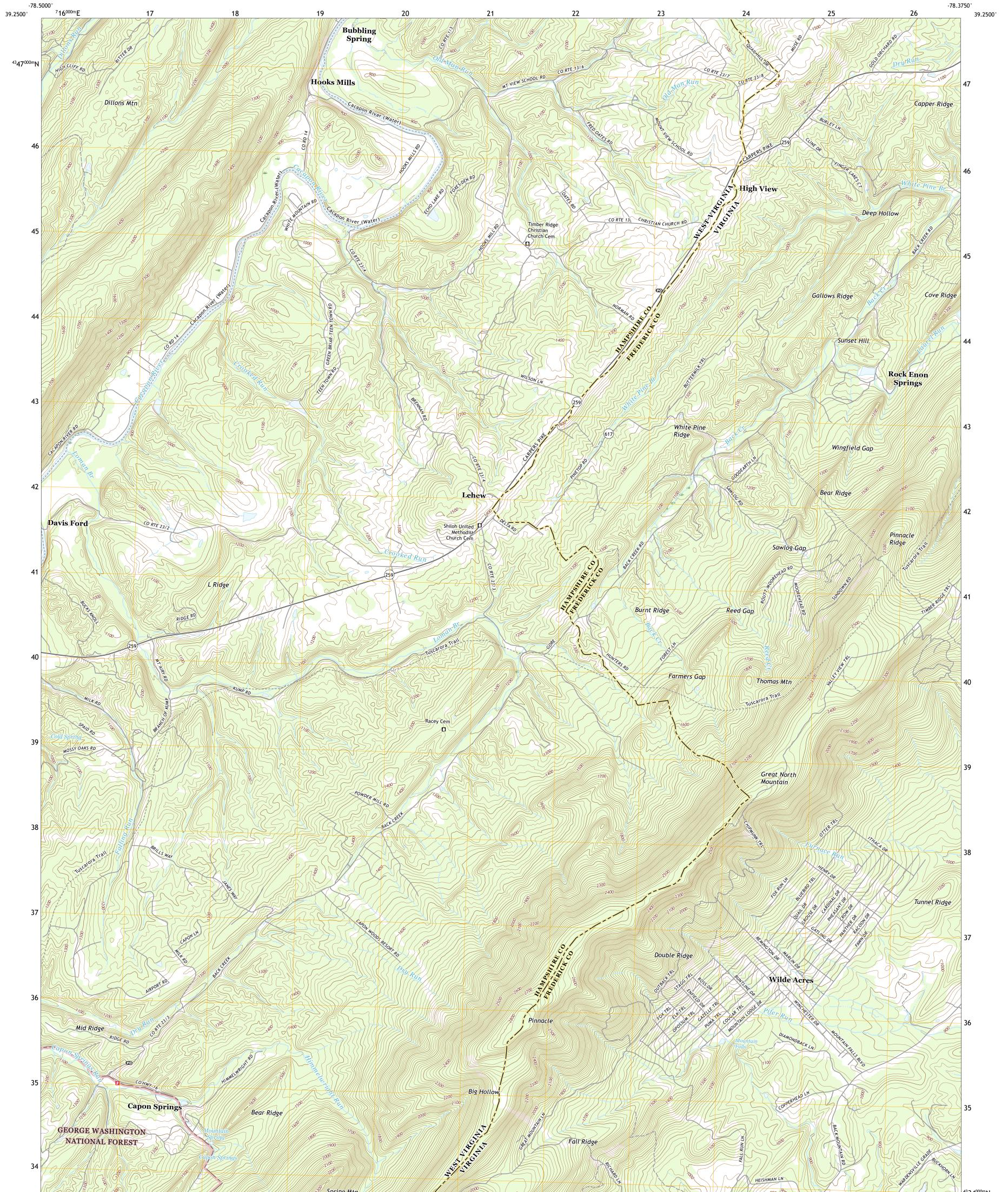




USSEST SEPARCE USSEST

CAPON SPRINGS QUADRANGLE WEST VIRGINIA - VIRGINIA 7.5-MINUTE SERIES






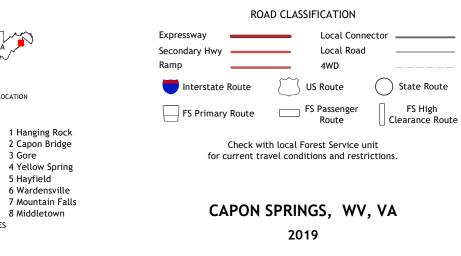
Produced by the United States Geological Survey North American Datum of 1983 (NAD83) World Geodetic System of 1984 (WGS84). Projection and 1 000-meter grid:Universal Transverse Mercator, Zone 175 This map is not a legal document. Boundaries may be generalized for this map scale. Private lands within government reservations may not be shown. Obtain permission before entering private lands.

WetlandsFWS	National	Wetlands	Inventory	1982
BoundariesMultiple	sources;	see metadata	file 2017	- 2018
Contours				
Hydrography				
Names			GNIS. 197	79 - 2016
	with limit	ted Forest Service	e updates, 2013	3 - 2016
Roads within US Forest	Service	Lands	FSTopo) Data
Roads		U.S. Census	Bureau,	2016
Imagery		NAIP, July	2016 - Septemb	oer 2016

MN

10°4′ 179 MILS





5 Hayfield

