
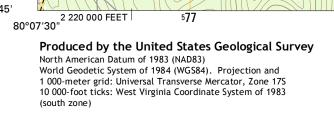


38°45'



585





577

5**78** 

**579** 

0° 357 10 MILS

UTM GRID AND 2016 MAGNETIC NORTH DECLINATION AT CENTER OF SHEET

U.S. National Grid

100,000-m Square ID

Grid Zone Designatio

<u>ND</u><sup>43</sup>00

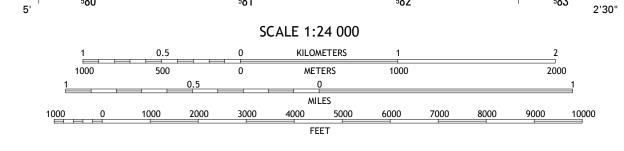
8° 52 ′ ́ 158 MILS

580

This map is not a legal document. Boundaries may be generalized for this map scale. Private lands within government reservations may not be shown. Obtain permission before entering private lands.

ImageryNAIP, December	2014
Roads U.S. Census Bureau, 2015 -	2016
NamesGNIS,	2016
HydrographyNational Hydrography Dataset,	2014
ContoursNational Elevation Dataset,	2006
Boundaries	2016

Wetlands......FWS National Wetlands Inventory 1977 - 2014



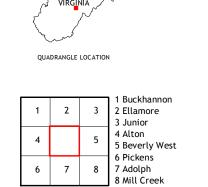
581

582

583

CONTOUR INTERVAL 40 FEET NORTH AMERICAN VERTICAL DATUM OF 1988

This map was produced to conform with the National Geospatial Program US Topo Product Standard, 2011. A metadata file associated with this product is draft version 0.6.19



ADJOINING QUADRANGLES

584



CASSITY, WV

2016

NSN. 7643016404046