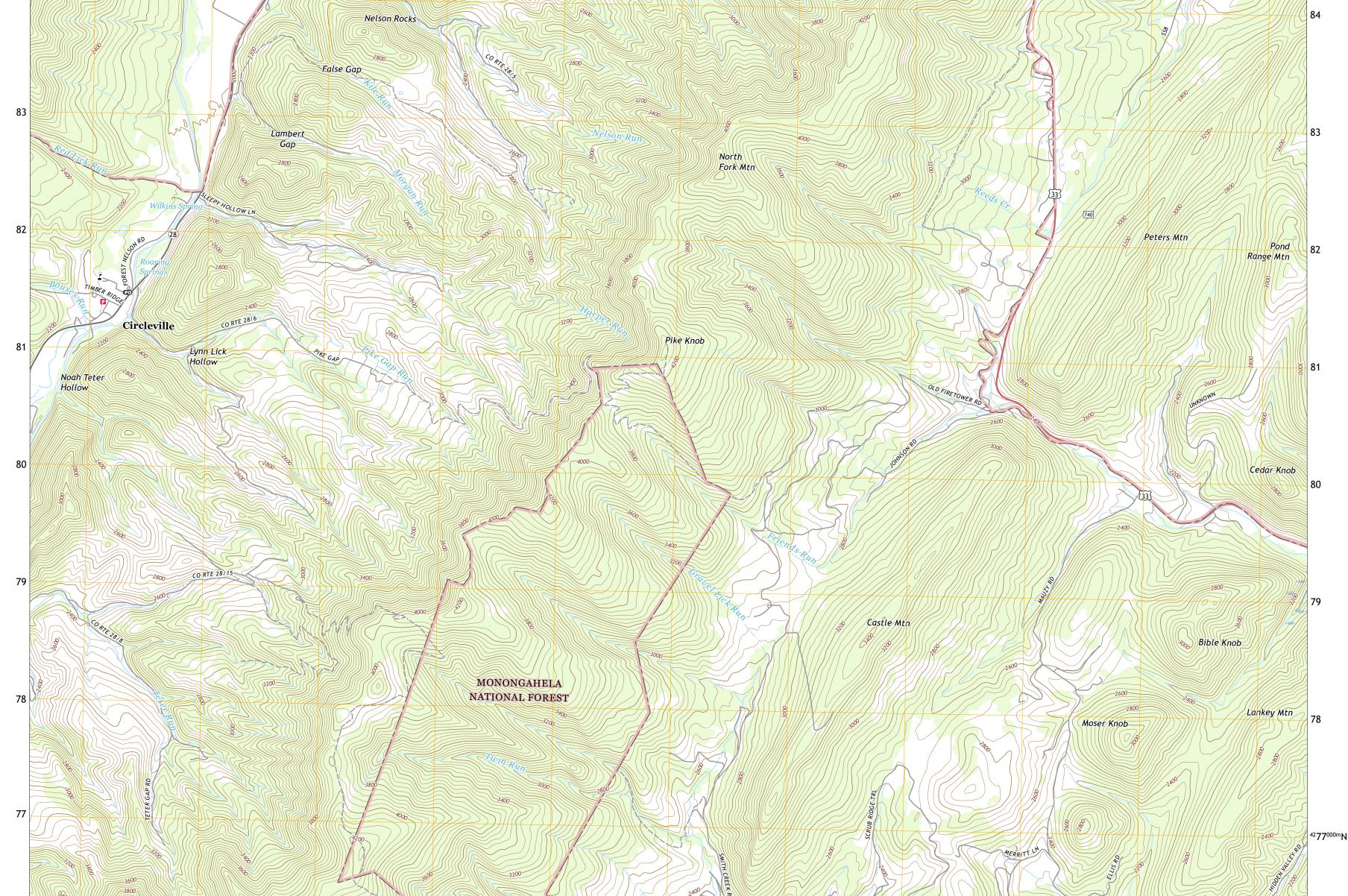




Nelson Gap





Produced by the United States Geological Survey North American Datum of 1983 (NAD83) World Geodetic System of 1984 (WGS84). Projection and 1 000-meter grid:Universal Transverse Mercator, Zone 17S This map is not a legal document. Boundaries may be generalized for this map scale. Private lands within government reservations may not be shown. Obtain permission before entering private lands.


84

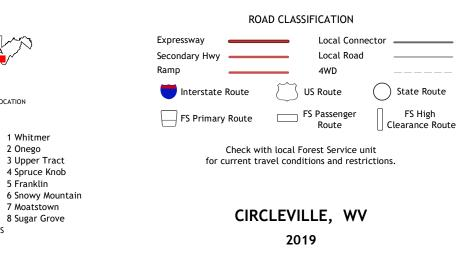
.....NAIP, September 2016 - October 2016 Imagery.... Roads.....National Hydrography Dataset, 2002 - 2019National Elevation Dataset, 2018Multiple sources; see metadata file 2017 - 2018 Hydrography..... Contours.. Boundaries.....FWS National Wetlands Inventory 1981 - 1982 Wetlands.....

MN

PC

9°21′ 166 MILS





1 Whitmer

5 Franklin

7 Moatstown

8 Sugar Grove

3 Upper Tract 4 Spruce Knob

2 Onego

87

86

85

NSN. 7 6 4 3 0 1 6 4 0 4 0 5 4 NGA REF NO. US GSX24 K 8 8 0 1