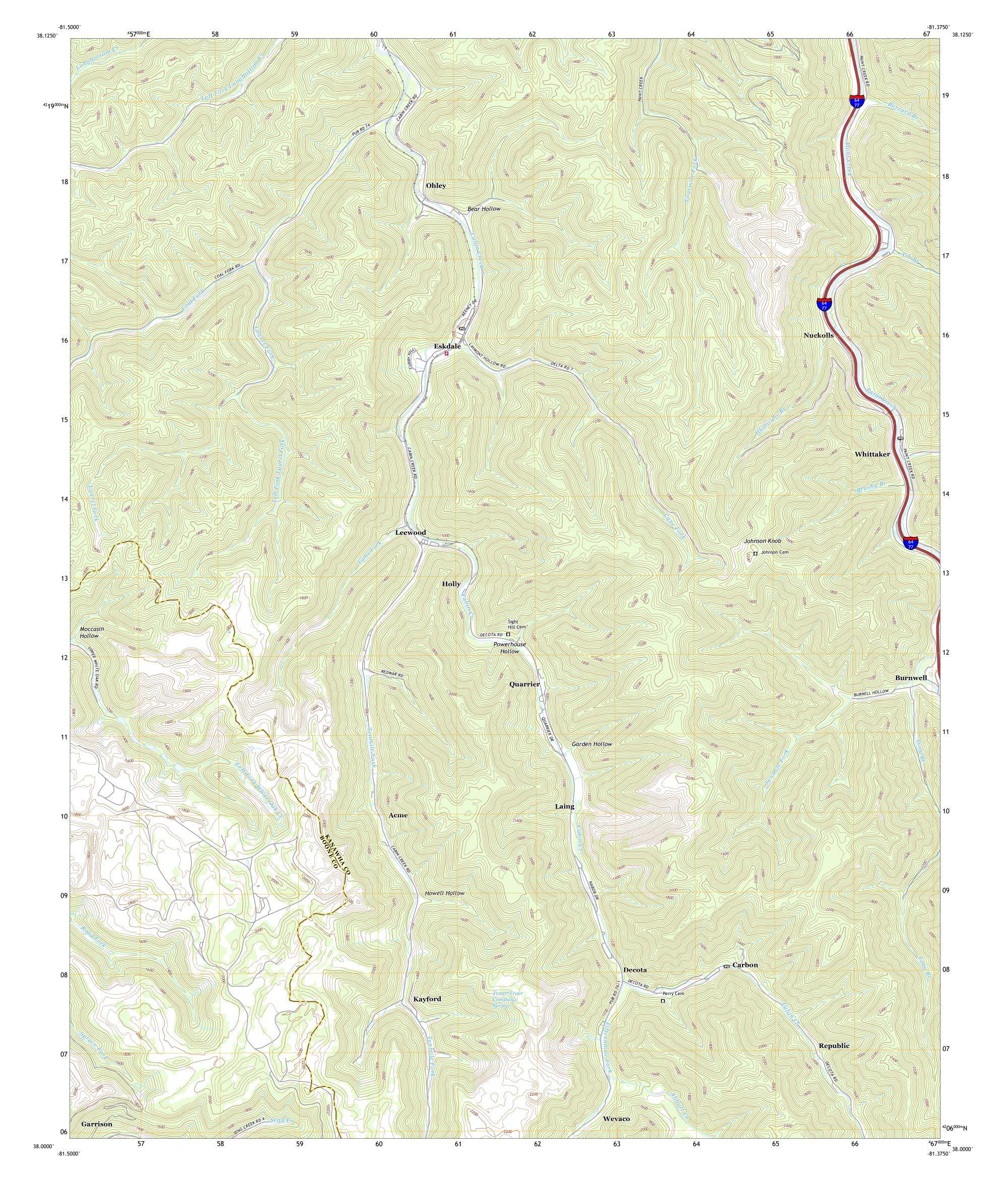



## U.S. DEPARTMENT OF THE INTERIOR U.S. GEOLOGICAL SURVEY

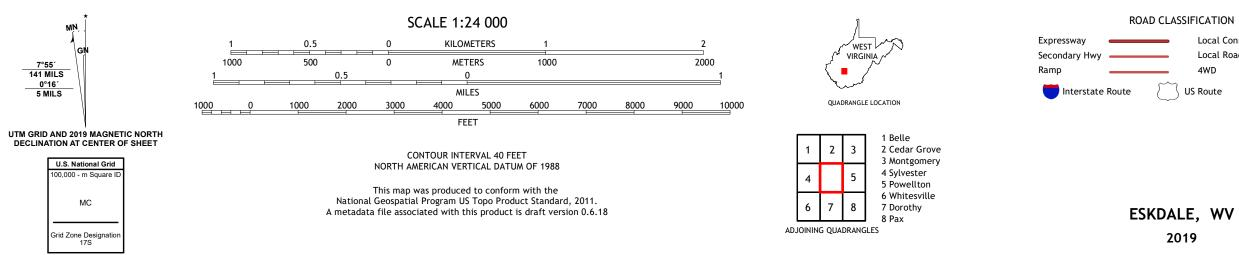


ESKDALE QUADRANGLE WEST VIRGINIA 7.5-MINUTE SERIES



Produced by the United States Geological Survey North American Datum of 1983 (NAD83) World Geodetic System of 1984 (WGS84). Projection and 1 000-meter grid:Universal Transverse Mercator, Zone 175 This map is not a legal document. Boundaries may be generalized for this map scale. Private lands within government reservations may not be shown. Obtain permission before entering private lands.





## NSN. 7 6 4 3 0 1 6 4 0 4 0 9 3 NGA REF NO. US GS X 2 4 K 1 4 5 3 7

Local Connector

\_\_\_\_

State Route

Local Road

4WD

US Route

2019

\_\_\_\_\_