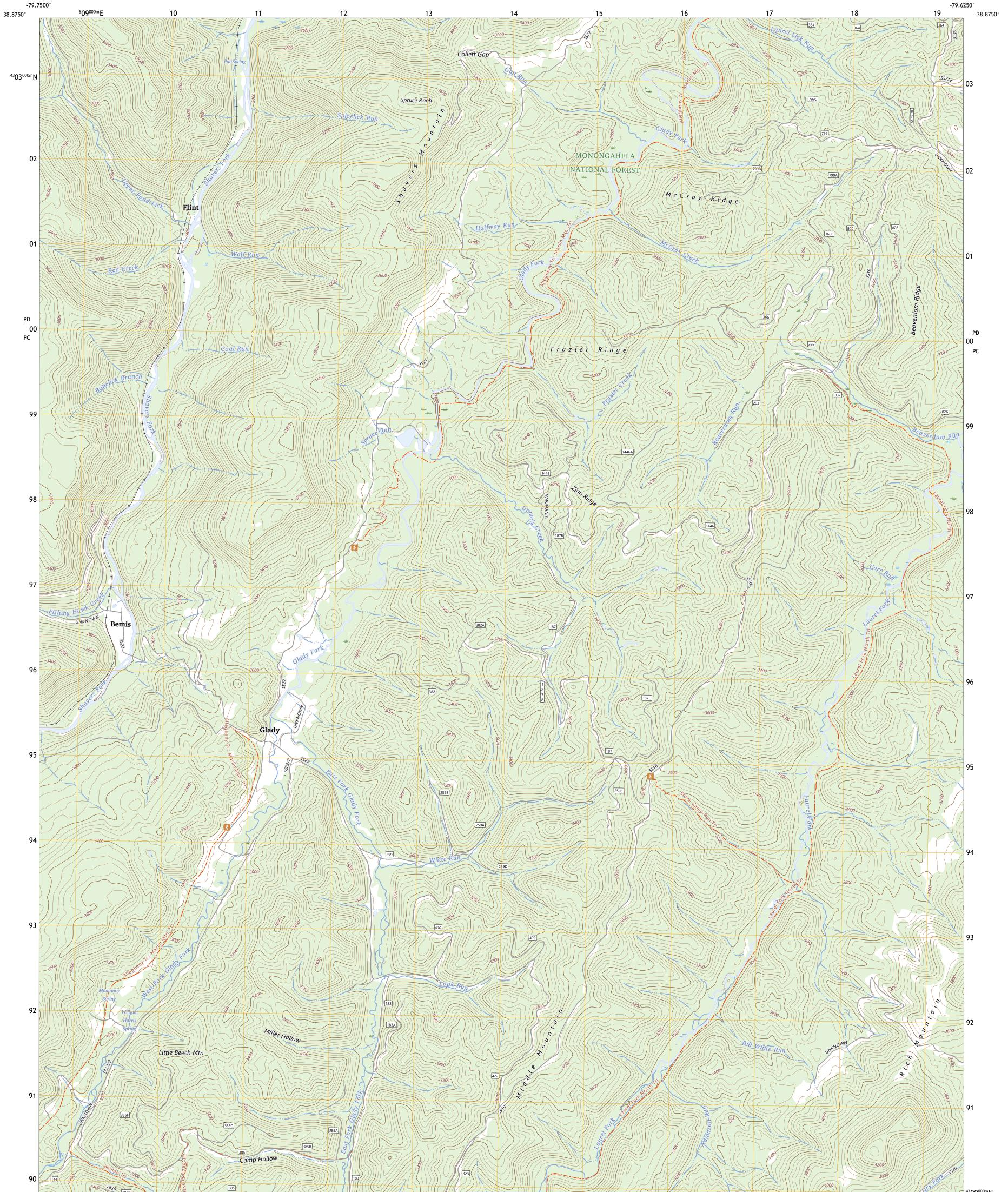




UTSIST STRUCT

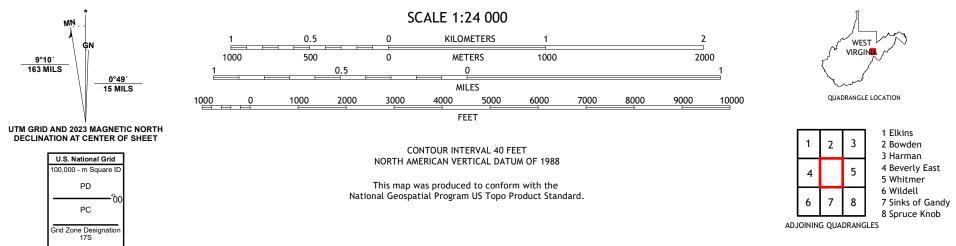
GLADY QUADRANGLE WEST VIRGINIA - RANDOLPH COUNTY 7.5-MINUTE SERIES

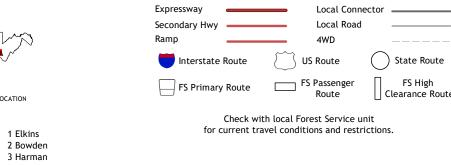




Produced by the United States Geological Survey North American Datum of 1983 (NAD83) World Geodetic System of 1984 (WGS84). Projection and 1 000-meter grid:Universal Transverse Mercator, Zone 175 This map is not a legal document. Boundaries may be generalized for this map scale. Private lands within government reservations may not be shown. Obtain permission before entering private lands.

1981 Wetlands..... ....FWS National Wetlands Inventory







## ROAD CLASSIFICATION

State Route