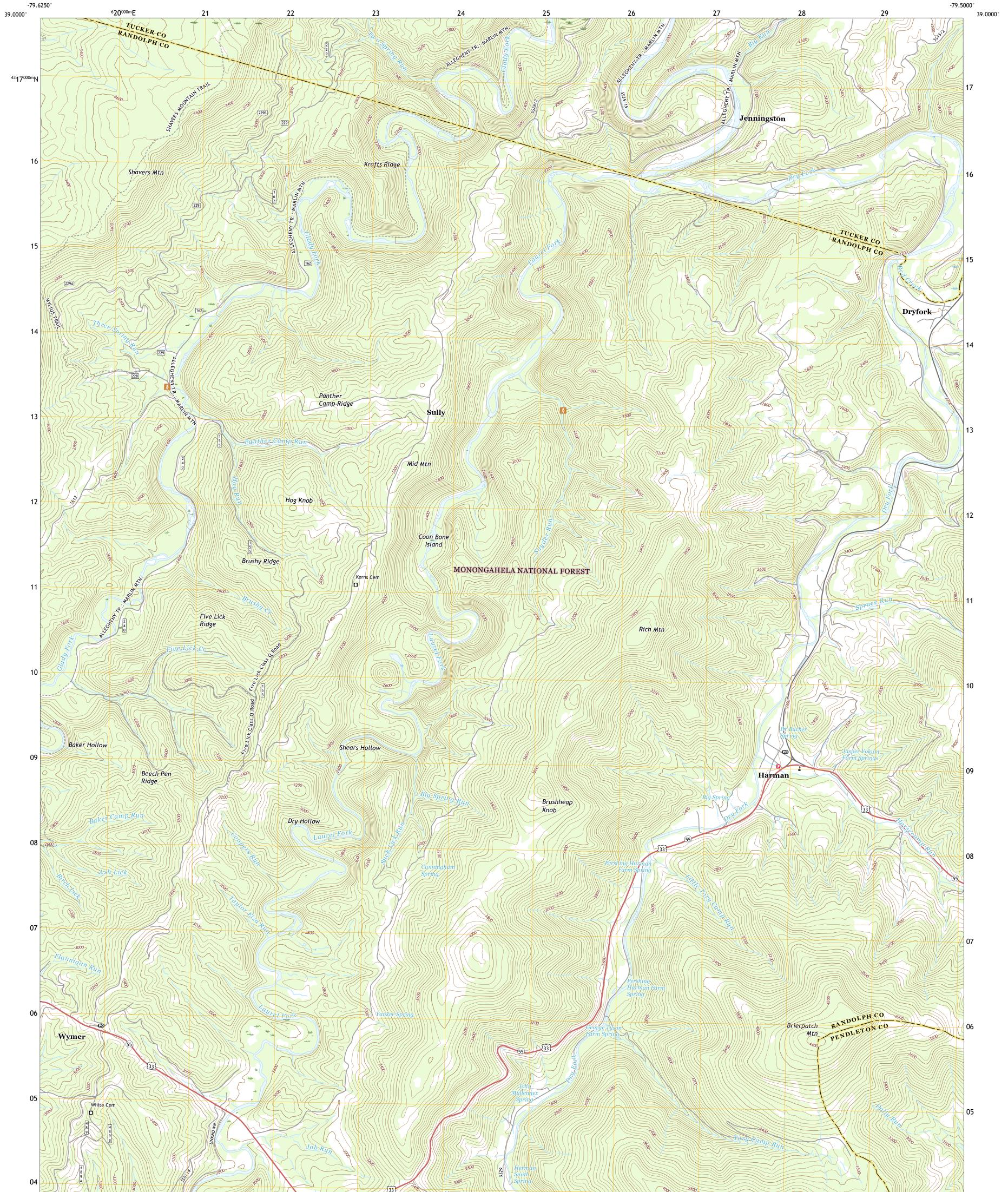


U.S. DEPARTMENT OF THE INTERIOR U.S. GEOLOGICAL SURVEY



ULS STORES

HARMAN QUADRANGLE WEST VIRGINIA 7.5-MINUTE SERIES






Produced by the United States Geological Survey North American Datum of 1983 (NAD83) World Geodetic System of 1984 (WGS84). Projection and 1 000-meter grid:Universal Transverse Mercator, Zone 17S This map is not a legal document. Boundaries may be generalized for this map scale. Private lands within government reservations may not be shown. Obtain permission before entering private lands.

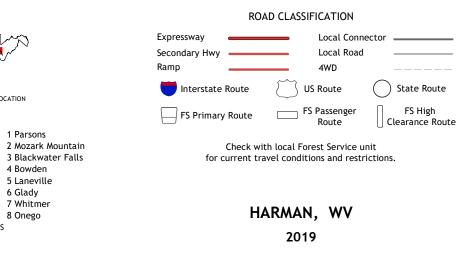
.....NAIP, September 2016 - October 2016 Imagery.... Roads.....FWS National Wetlands Inventory 1976 - 2009 Wetlands.....

MN

PD

9°19′ 166 MILS





1 Parsons

4 Bowden

5 Laneville

6 Glady

8 Onego

7 Whitmer

NSN. 7 6 4 3 0 1 6 4 0 4 1 3 4 NGA REF NO. US GSX24 K 1 9 3 5 5