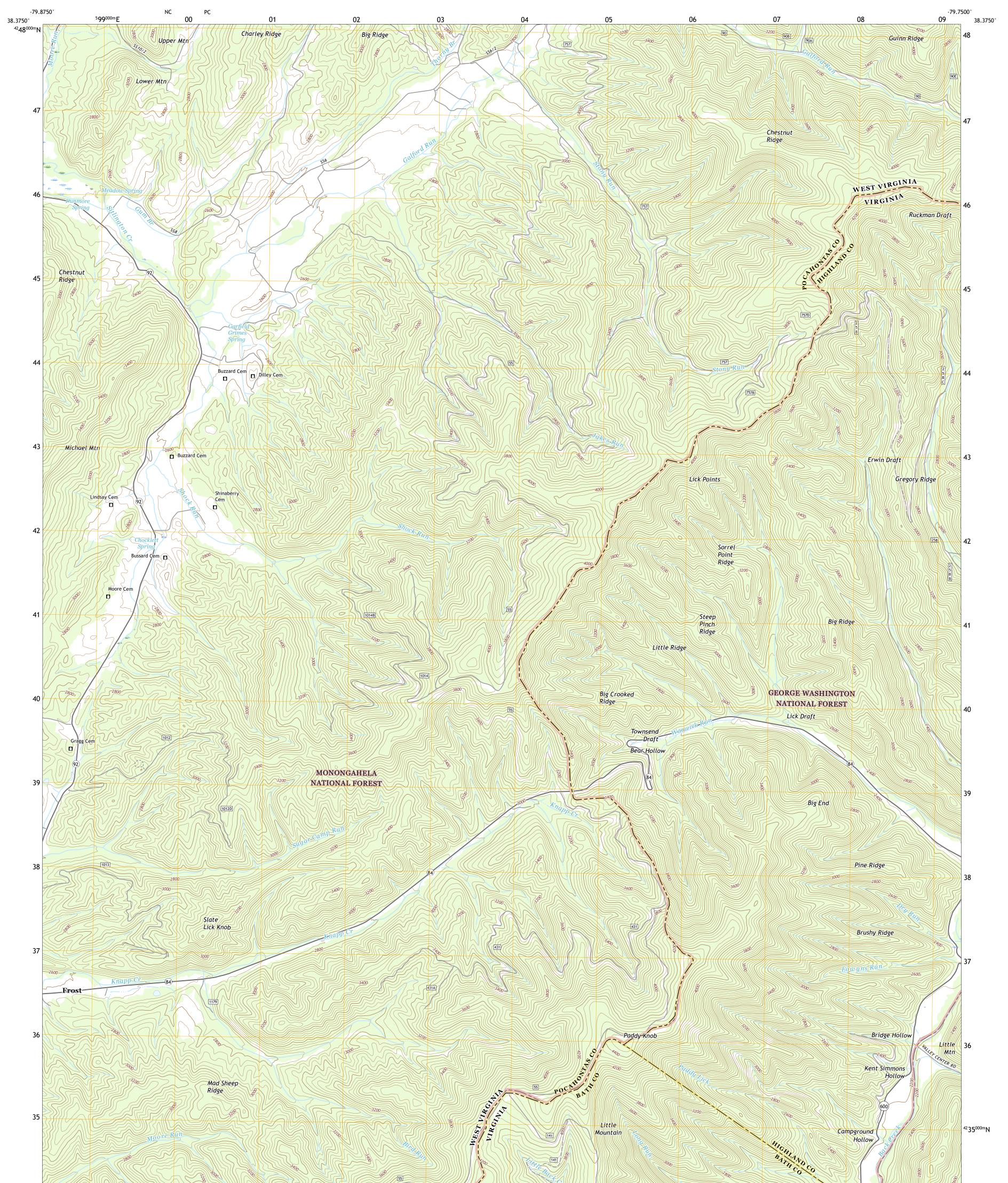




PADDY KNOB QUADRANGLE WEST VIRGINIA - VIRGINIA 7.5-MINUTE SERIES






Produced by the United States Geological Survey North American Datum of 1983 (NAD83) World Geodetic System of 1984 (WGS84). Projection and 1 000-meter grid:Universal Transverse Mercator, Zone 17S This map is not a legal document. Boundaries may be generalized for this map scale. Private lands within government reservations may not be shown. Obtain permission before entering private lands.

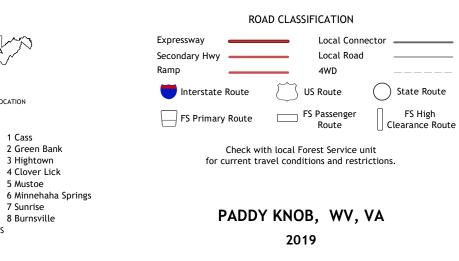
.....NAIP, April 2016 - October 2016 Imagery.... Roads..... Roads.......U.S. Census Bureau, 2016 Roads within US Forest Service Lands.......FSTopo Data with limited Forest Service updates, 2013 - 2016 Names... Hydrography.....Multiple sources; see metadata file 2017 - 2018 Contours.. Boundaries.... ..FWS National Wetlands Inventory 1982 Wetlands.....

MŅ

NC

9°2′ 161 MILS





1 Cass 2 Green Bank

3 Hightown

5 Mustoe

7 Sunrise

8 Burnsville

4 Clover Lick

NSN. 7 6 4 3 0 1 6 4 0 4 2 5 5 NGA REF NO. US GSX24 K 3 3 8 6 6