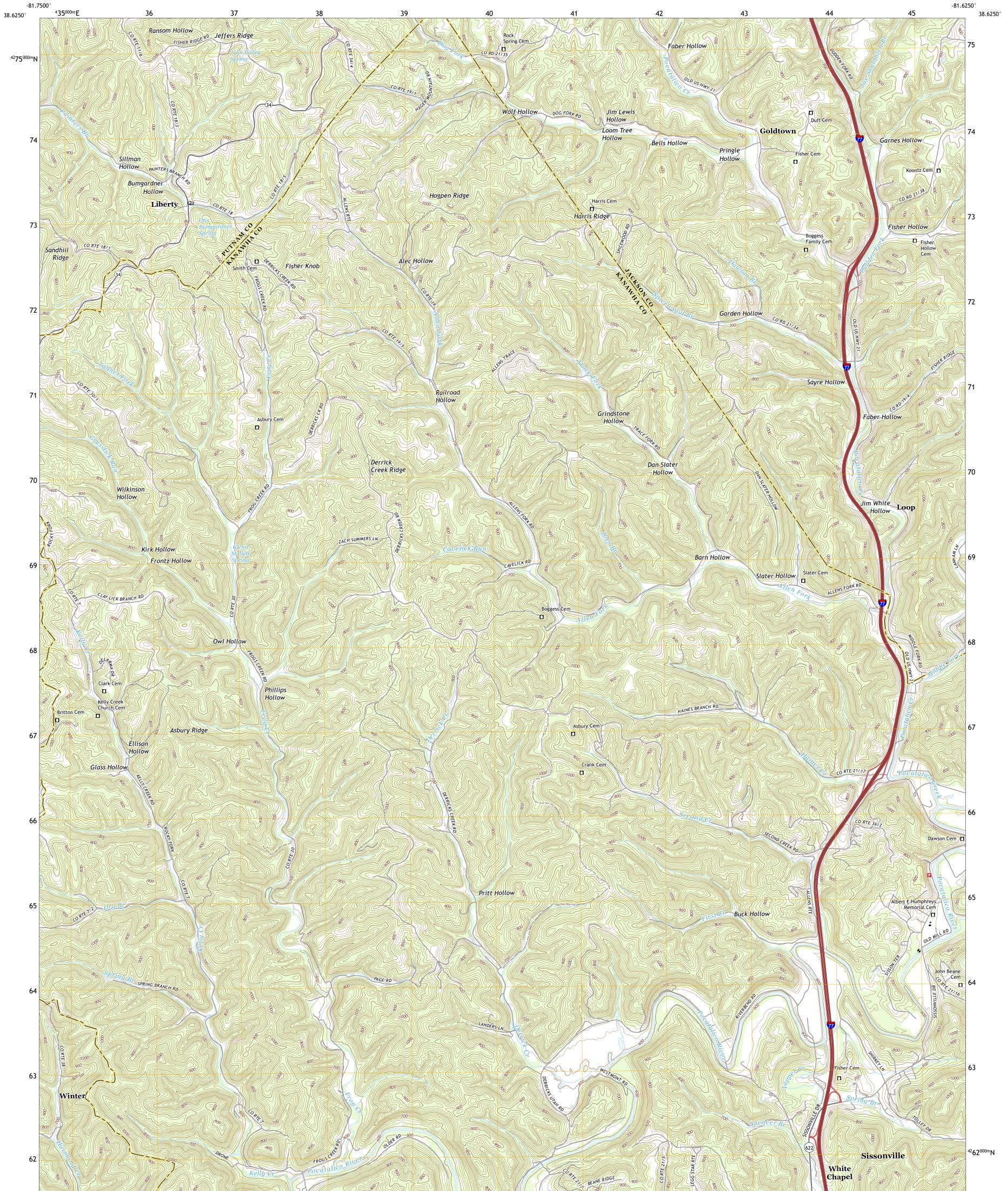
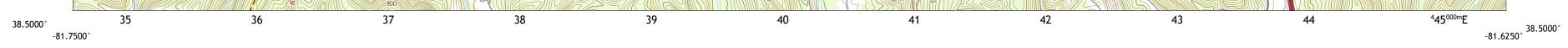




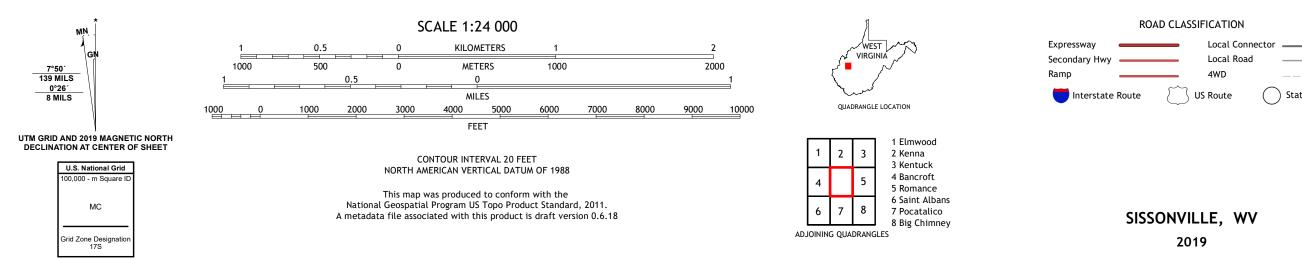
SISSONVILLE QUADRANGLE WEST VIRGINIA 7.5-MINUTE SERIES





Produced by the United States Geological Survey North American Datum of 1983 (NAD83) World Geodetic System of 1984 (WGS84). Projection and 1 000-meter grid:Universal Transverse Mercator, Zone 175 This map is not a legal document. Boundaries may be generalized for this map scale. Private lands within government reservations may not be shown. Obtain permission before entering private lands.

.........NAIP, September 2016 - October 2016 U.S. Census Bureau, 2016GNIS, 1980 - 2019 Imagery.... Roads..... Names.....National Hydrography Dataset, 2001National Elevation Dataset, 2006Multiple sources; see metadata file 2017 - 2018 Hydrography..... Contours.. Boundaries... 1984 Wetlands... ..FWS National Wetlands Inventory



State Route