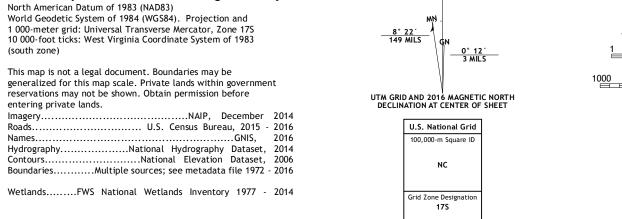


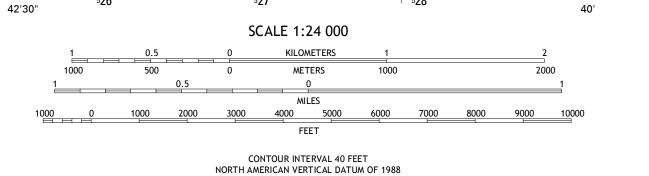
Produced by the United States Geological Survey North American Datum of 1983 (NAD83) World Geodetic System of 1984 (WGS84). Projection and 1 000-meter grid: Universal Transverse Mercator, Zone 17S 10 000-foot ticks: West Virginia Coordinate System of 1983 (south zone) (south zone)

entering private lands.

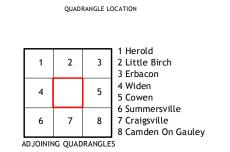
Imagery... Roads.....

Names....





This map was produced to conform with the National Geospatial Program US Topo Product Standard, 2011. A metadata file associated with this product is draft version 0.6.19



WEST

ROAD CLASSIFICATION Expressway Local Connector 🛛 🗕 Secondary Hwy Local Road ____ _ Ramp 4WD _ US Route State Route 🛑 Interstate Route

TIOGA, WV

2016

