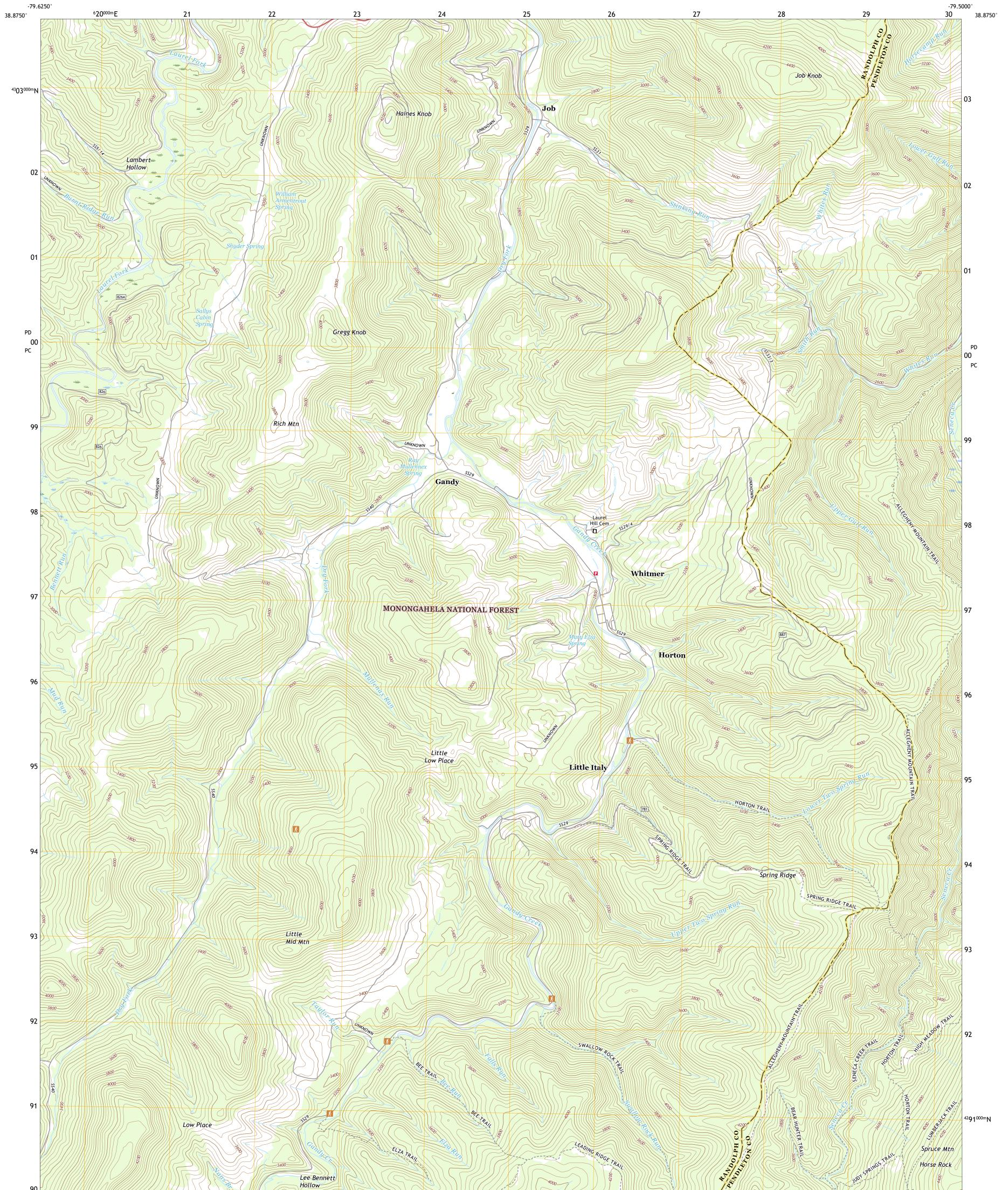


The National Map US Topo

WHITMER QUADRANGLE WEST VIRGINIA 7.5-MINUTE SERIES





Produced by the United States Geological Survey North American Datum of 1983 (NAD83) World Geodetic System of 1984 (WGS84). Projection and 1 000-meter grid:Universal Transverse Mercator, Zone 17S This map is not a legal document. Boundaries may be generalized for this map scale. Private lands within government reservations may not be shown. Obtain permission before entering private lands.


....NAIP, September 2016 - October 2016 Imagery.... Roads..... ...FWS National Wetlands 1981 Wetlands..... Inventory

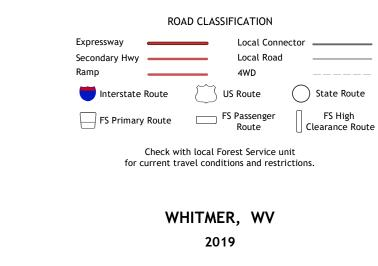
MŅ

PD

PC

9°17′ 165 MILS





## NSN. 7 6 4 3 0 1 6 4 0 4 3 8 2 NGA REF NO. US GS X 2 4 K 4 8 9 0 1