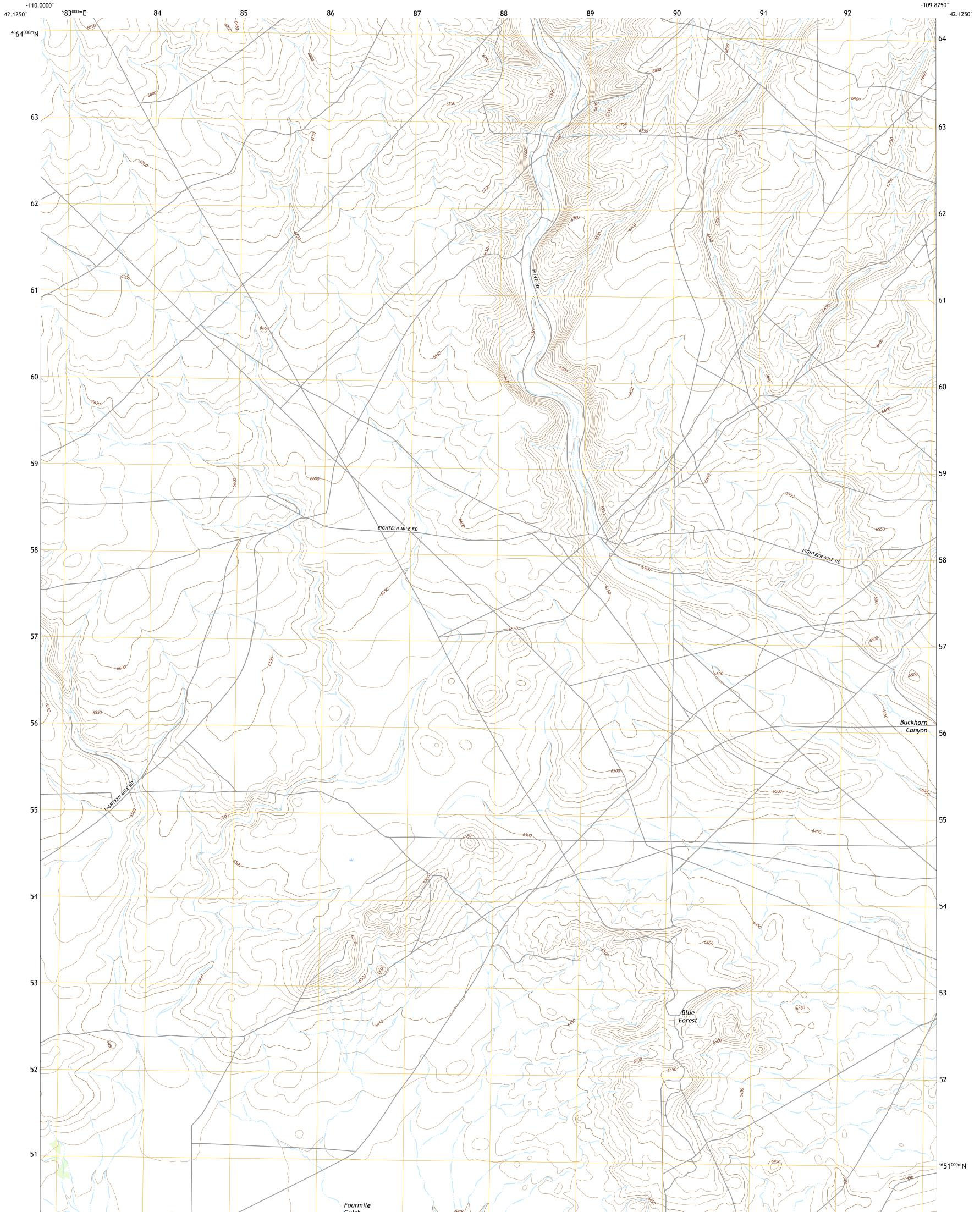
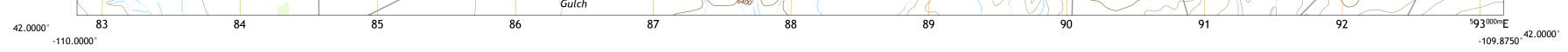


U.S. GEOLOGICAL SURVEY

## The National Map US Topo

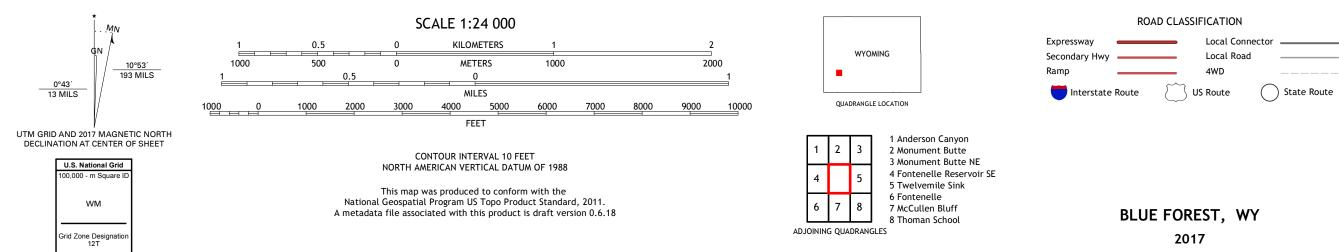
BLUE FOREST QUADRANGLE WYOMING - SWEETWATER COUNTY 7.5-MINUTE SERIES





Produced by the United States Geological Survey North American Datum of 1983 (NAD83) World Geodetic System of 1984 (WGS84). Projection and 1 000-meter grid:Universal Transverse Mercator, Zone 12T This map is not a legal document. Boundaries may be generalized for this map scale. Private lands within government reservations may not be shown. Obtain permission before entering private lands.

Imagery.... Roads..... Names..... Names...... Hydrography...... Contours........ Boundaries.......Multiple sources; Public Land Survey System...... Wetlands.......FWS Nationa Wetlands 1983 Inventory



## NSN. 7643016404556 NGA REF NO. US GSX24K4492

\_\_\_\_