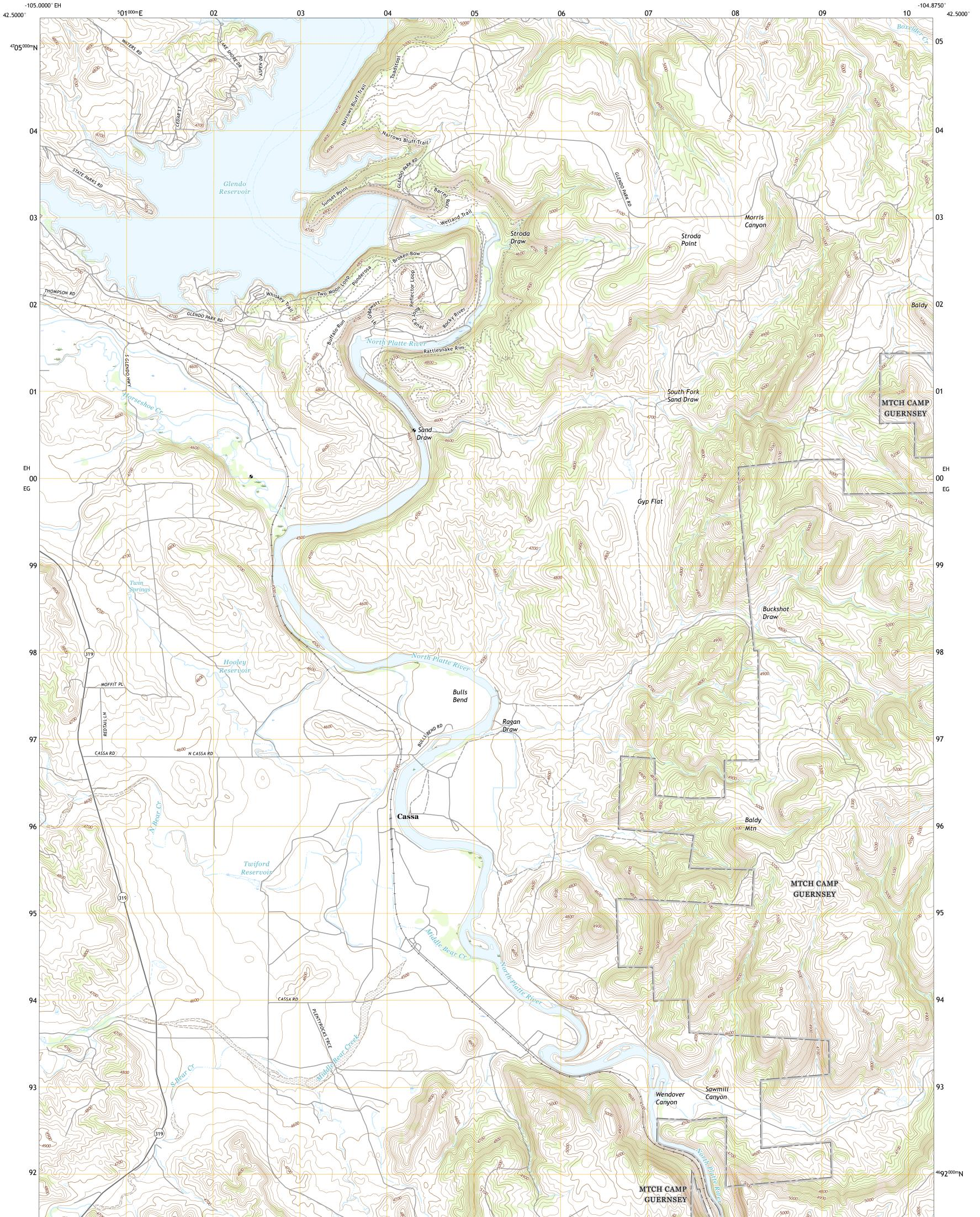
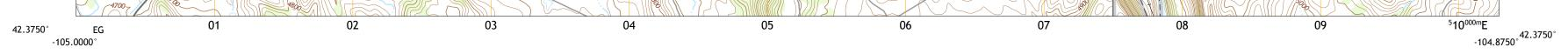


U.S. DEPARTMENT OF THE INTERIOR U.S. GEOLOGICAL SURVEY



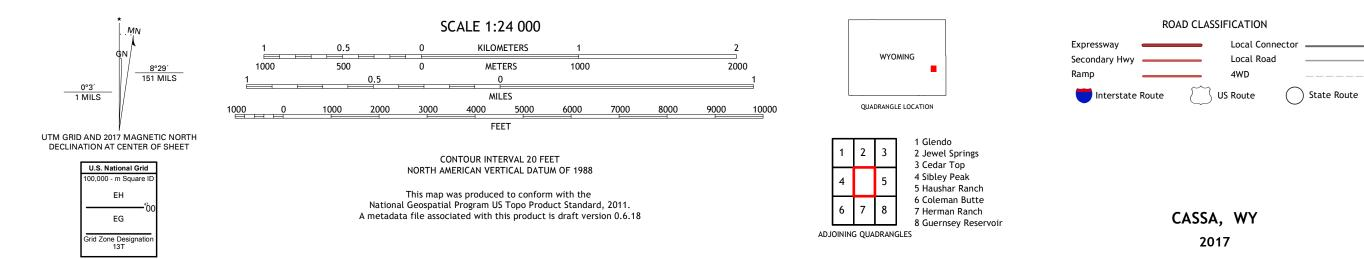
CASSA QUADRANGLE WYOMING - PLATTE COUNTY 7.5-MINUTE SERIES





Produced by the United States Geological Survey North American Datum of 1983 (NAD83) World Geodetic System of 1984 (WGS84). Projection and 1 000-meter grid:Universal Transverse Mercator, Zone 13T This map is not a legal document. Boundaries may be generalized for this map scale. Private lands within government reservations may not be shown. Obtain permission before entering private lands.

Imagery......NAIP, June 2015 - October 2015Roads......U.S.CensusNames......GNIS, 1979 - 2011Hydrography.....NationalHydrographyDataset, 2005Contours.....NationalElevationBoundaries.....Multiplesources; seemetadatafile2014 -2016PublicLandSurveySystem......BLM, 2017Wetlands......FWSNationalWetlandsInventory1980 -1982



NGA REF NO. US GS X 2 4 K 7 5 4 1