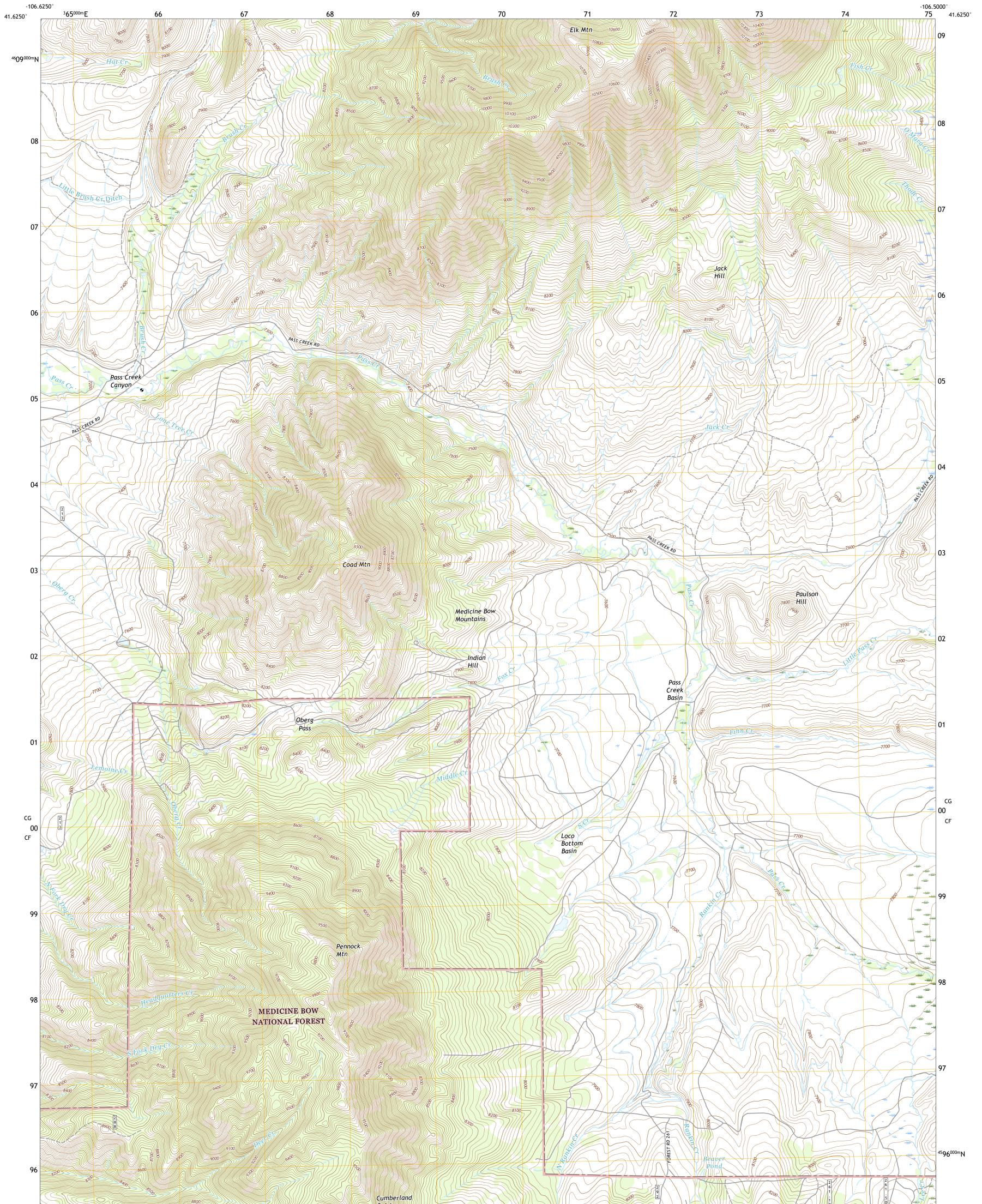






COAD MOUNTAIN QUADRANGLE WYOMING - CARBON COUNTY 7.5-MINUTE SERIES




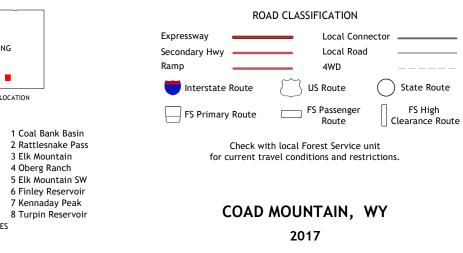


**Produced by the United States Geological Survey** North American Datum of 1983 (NAD83) World Geodetic System of 1984 (WGS84). Projection and 1 000-meter grid:Universal Transverse Mercator, Zone 13T This map is not a legal document. Boundaries may be generalized for this map scale. Private lands within government reservations may not be shown. Obtain permission before entering private lands.

.....NAIP, September 2015 - October 2015 Imagery.... Roads.....  GN

1°2′ 18 MILS





3 Elk Mountain

## NSN. 7 6 4 3 0 1 6 4 0 4 7 3 2 NGA REF NO. US GS X 2 4 K 9 3 1 0