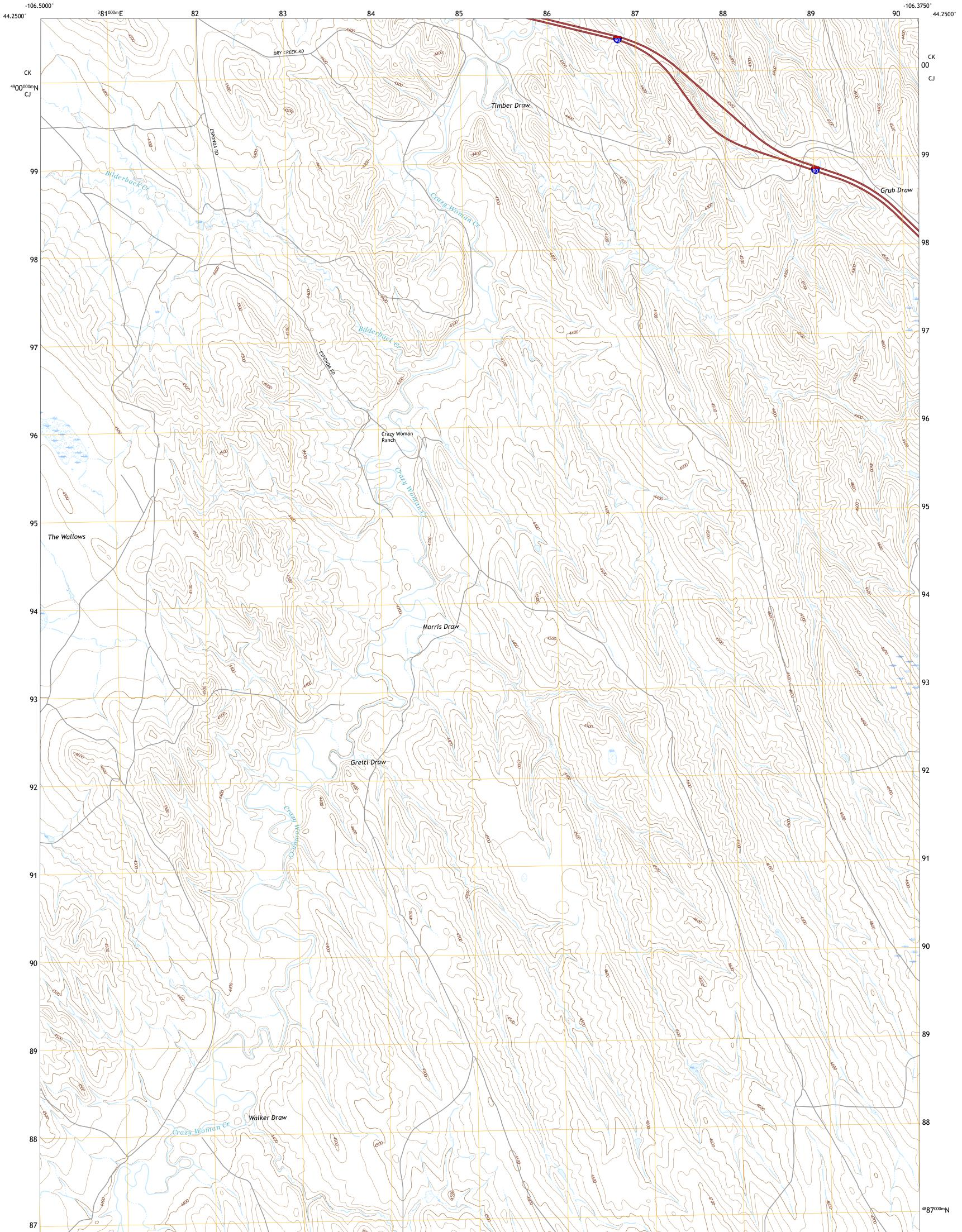
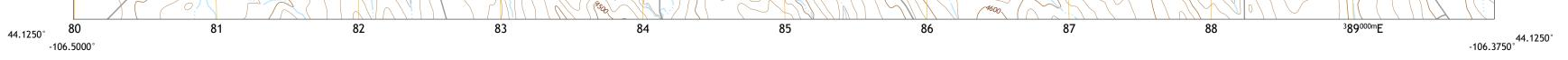


## U.S. DEPARTMENT OF THE INTERIOR U.S. GEOLOGICAL SURVEY



CRAZY WOMAN RANCH QUADRANGLE WYOMING - JOHNSON COUNTY 7.5-MINUTE SERIES





**Produced by the United States Geological Survey** North American Datum of 1983 (NAD83) World Geodetic System of 1984 (WGS84). Projection and 1 000-meter grid:Universal Transverse Mercator, Zone 13T This map is not a legal document. Boundaries may be generalized for this map scale. Private lands within government reservations may not be shown. Obtain permission before entering private lands.

 Imagery......NAIP, July 2017 - January 2018

 Roads......NAIP, July 2017 - January 2018

 Roads......Naironal Bureau, 2017

 Names......GNIS, 1979 - 1994

 Hydrography......Say

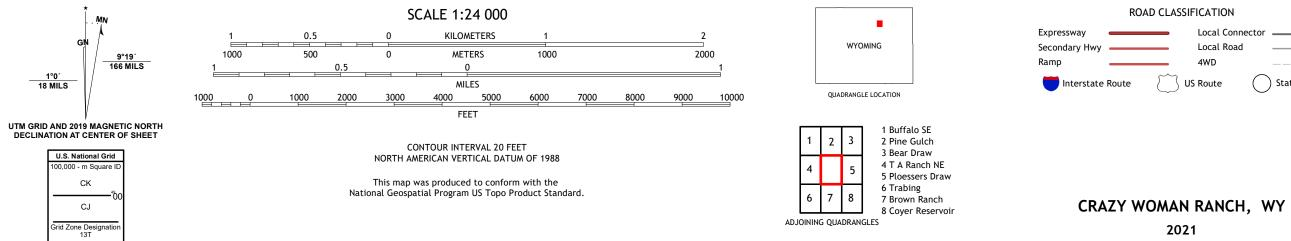
 National Hydrography Dataset, 2002 - 2021

 Contours......National Elevation Dataset, 2004

 Boundaries......Multiple sources; see metadata file 2019 - 2021

 Public Land Survey System........BLM, 2020

 Wetlands.......FWS National Wetlands Inventory 1997





2021

