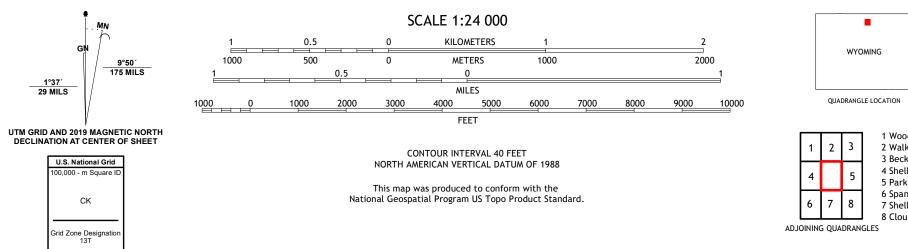
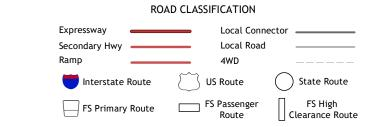
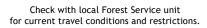




Produced by the United States Geological Survey North American Datum of 1983 (NAD83) World Geodetic System of 1984 (WGS84). Projection and 1 000-meter grid:Universal Transverse Mercator, Zone 13T This map is not a legal document. Boundaries may be generalized for this map scale. Private lands within government reservations may not be shown. Obtain permission before entering private lands.







DOME LAKE QUADRANGLE

WYOMING 7.5-MINUTE SERIES

USEST SEPARCE USEST SEPARCE



1 Woodrock

3 Beckton 4 Shell Reservoir

5 Park Reservoir

6 Spanish Point 7 Shell Lake 8 Cloud Peak

2 Walker Mountain

