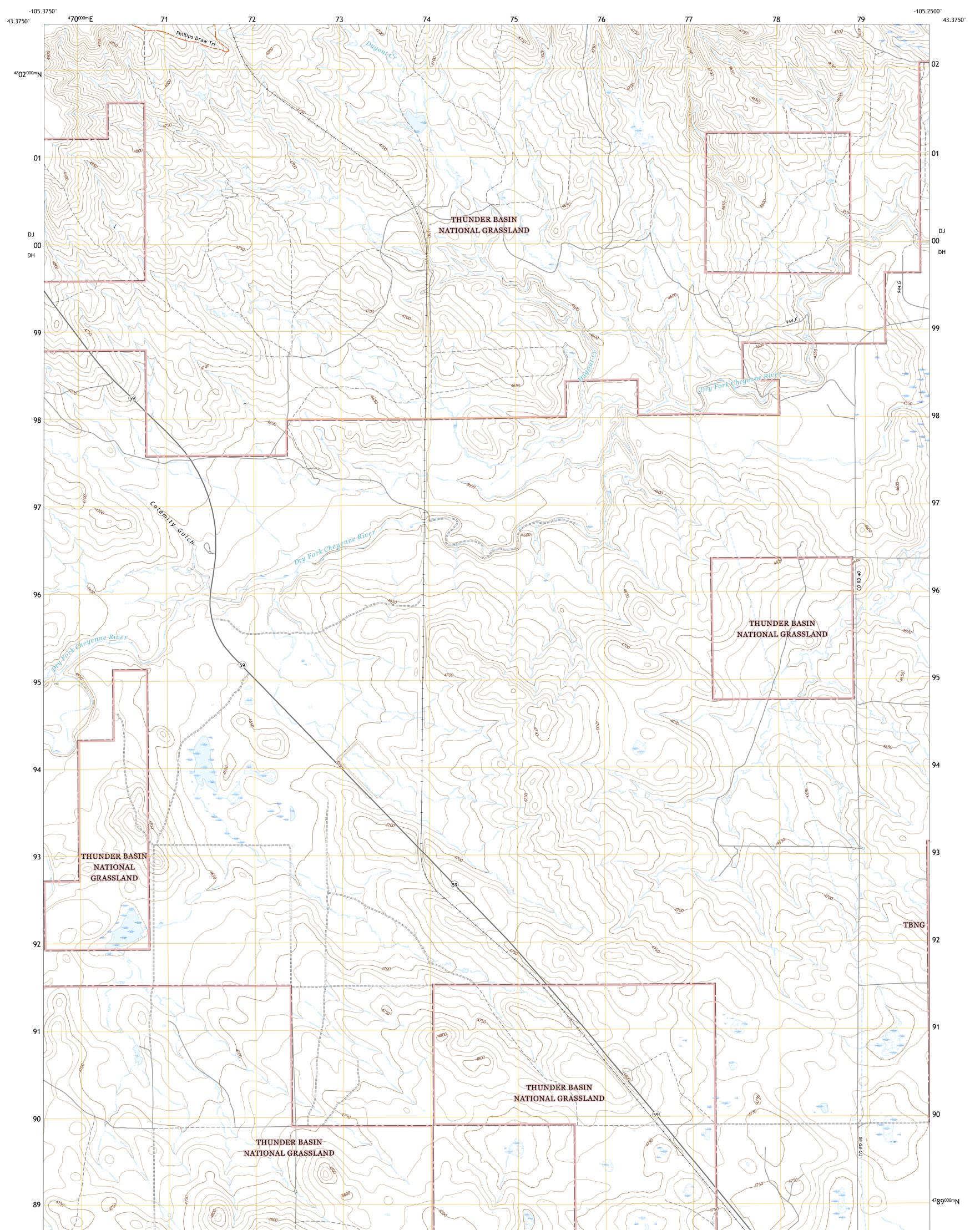


U.S. DEPARTMENT OF THE INTERIOR U.S. GEOLOGICAL SURVEY



USSI STRATE

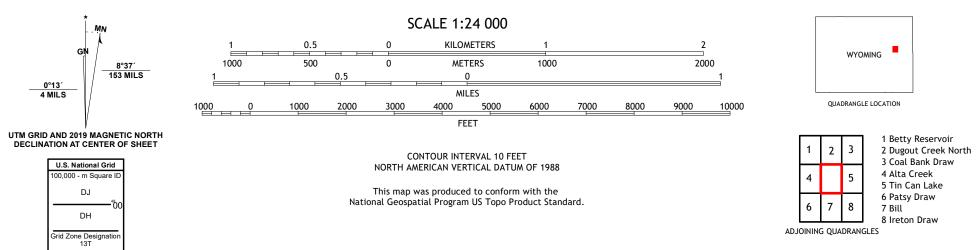
DUGOUT CREEK SOUTH QUADRANGLE WYOMING - CONVERSE COUNTY 7.5-MINUTE SERIES

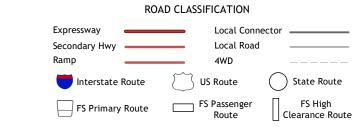


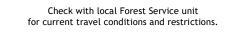


Produced by the United States Geological Survey North American Datum of 1983 (NAD83) World Geodetic System of 1984 (WGS84). Projection and 1 000-meter grid:Universal Transverse Mercator, Zone 13T This map is not a legal document. Boundaries may be generalized for this map scale. Private lands within government reservations may not be shown. Obtain permission before entering private lands.

Imagery.....NAIP, June 2017 - October 2017 Roads.....U.S. Census Bureau, 2017 Roads within US Forest Service Lands......FSTopo Data







1 Betty Reservoir



