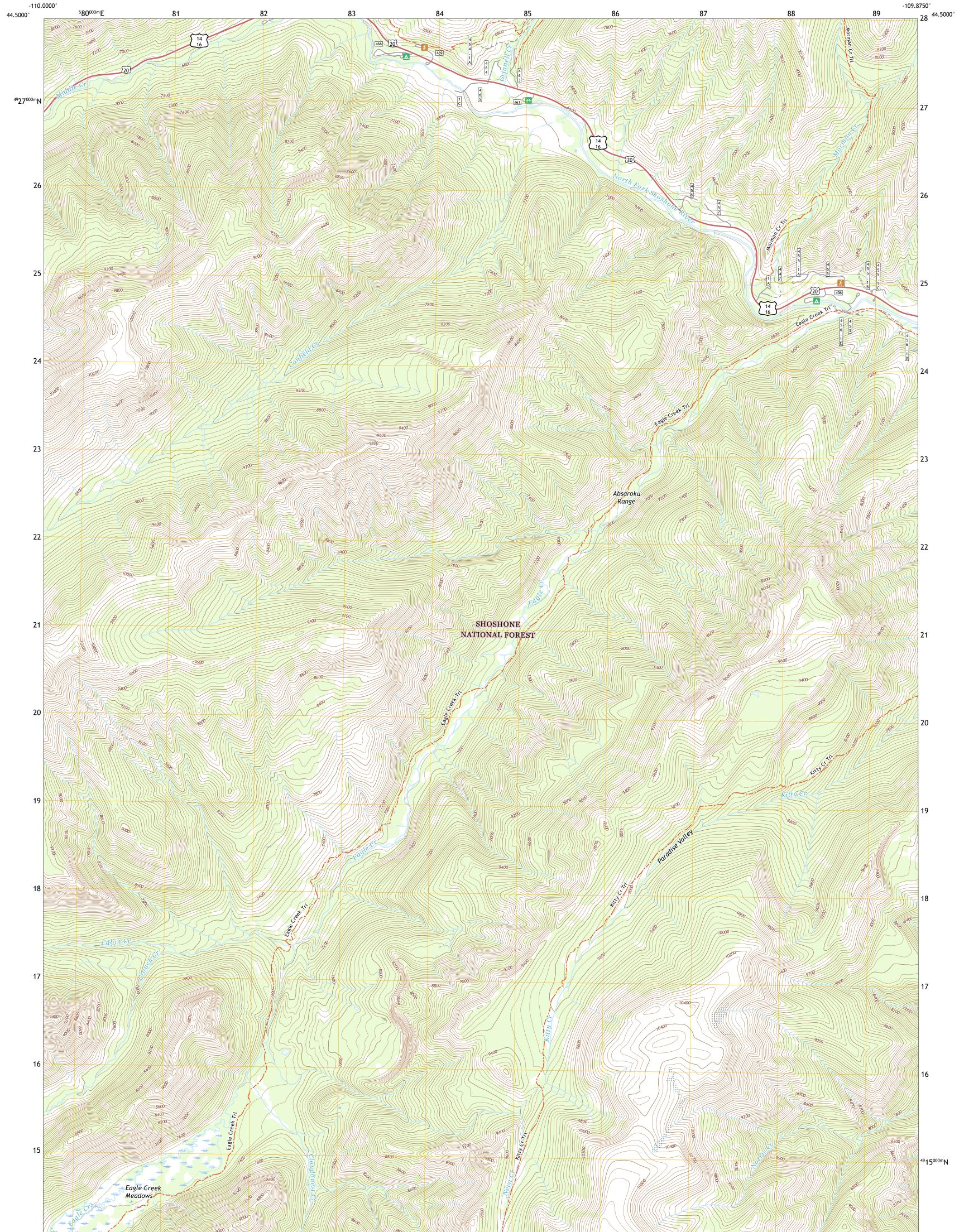


The National Map US Topo

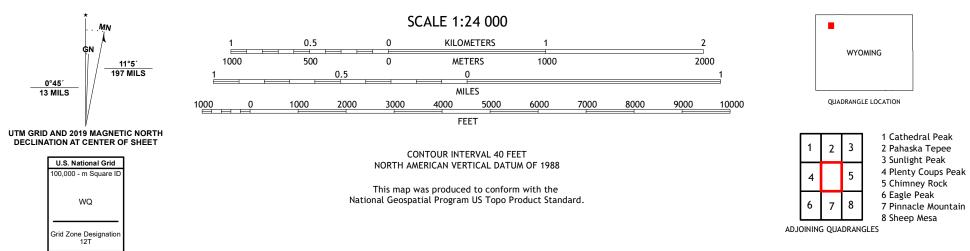
ULST SERVICE

EAGLE CREEK QUADRANGLE WYOMING - PARK COUNTY 7.5-MINUTE SERIES

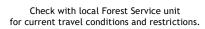




Produced by the United States Geological Survey North American Datum of 1983 (NAD83) World Geodetic System of 1984 (WGS84). Projection and 1 000-meter grid:Universal Transverse Mercator, Zone 12T This map is not a legal document. Boundaries may be generalized for this map scale. Private lands within government reservations may not be shown. Obtain permission before entering private lands.







ROAD CLASSIFICATION





## NSN. 7 6 4 3 0 1 6 4 0 4 8 9 0 NGA REF NO. U S G S X 2 4 K 1 3 2 3 8