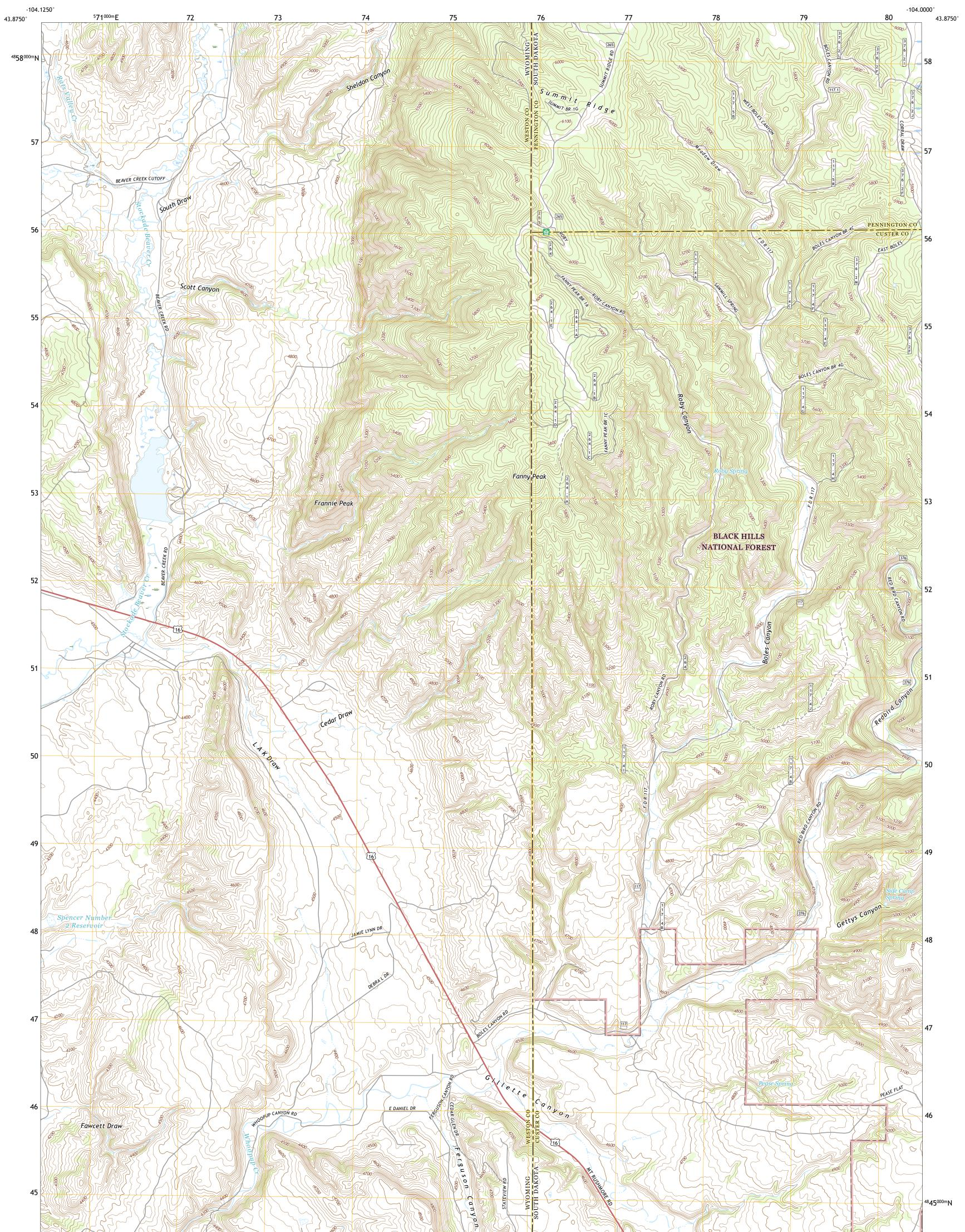




DUEST SERVER

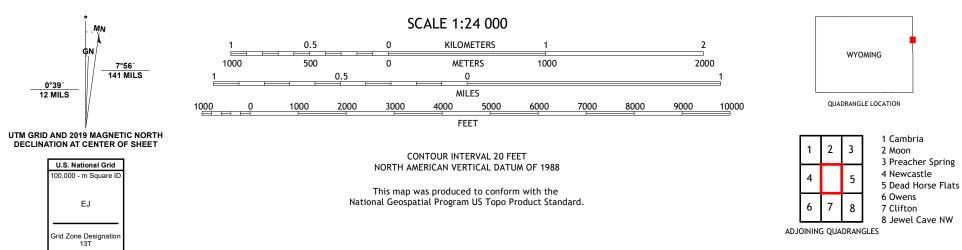
FANNY PEAK QUADRANGLE WYOMING - SOUTH DAKOTA 7.5-MINUTE SERIES



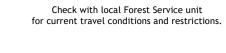


Produced by the United States Geological Survey North American Datum of 1983 (NAD83) World Geodetic System of 1984 (WGS84). Projection and 1 000-meter grid:Universal Transverse Mercator, Zone 13T This map is not a legal document. Boundaries may be generalized for this map scale. Private lands within government reservations may not be shown. Obtain permission before entering private lands.

Imagery......NAIP, June 2017 - August 2020 Roads......FSTopo Data with limited Forest Service updates, 2013 - 2017 Names......GNIS, 1980 - 2020 Hydrography.....National Hydrography Dataset, 2004 - 2019 Contours.....National Elevation Dataset, Not Available Boundaries......Multiple sources; see metadata file 2017 - 2021 Public Land Survey System.......BLM, 2017 - 2020 Wetlands......FWS National Wetlands Inventory 1982







FANNY PEAK, WY, SD

