


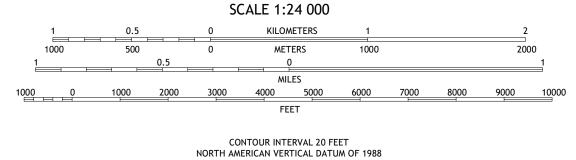
Produced by the United States Geological Survey

North American Datum of 1983 (NAD83) World Geodetic System of 1984 (WGS84). Projection and 1 000-meter grid:Universal Transverse Mercator, Zone 13T

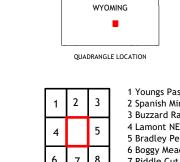


CG

Grid Zone Designation



This map was produced to conform with the National Geospatial Program US Topo Product Standard.



ROAD CLASSIFICATION

US Route

Secondary Hwy -

Interstate Route

Ramp

Local Road

4WD