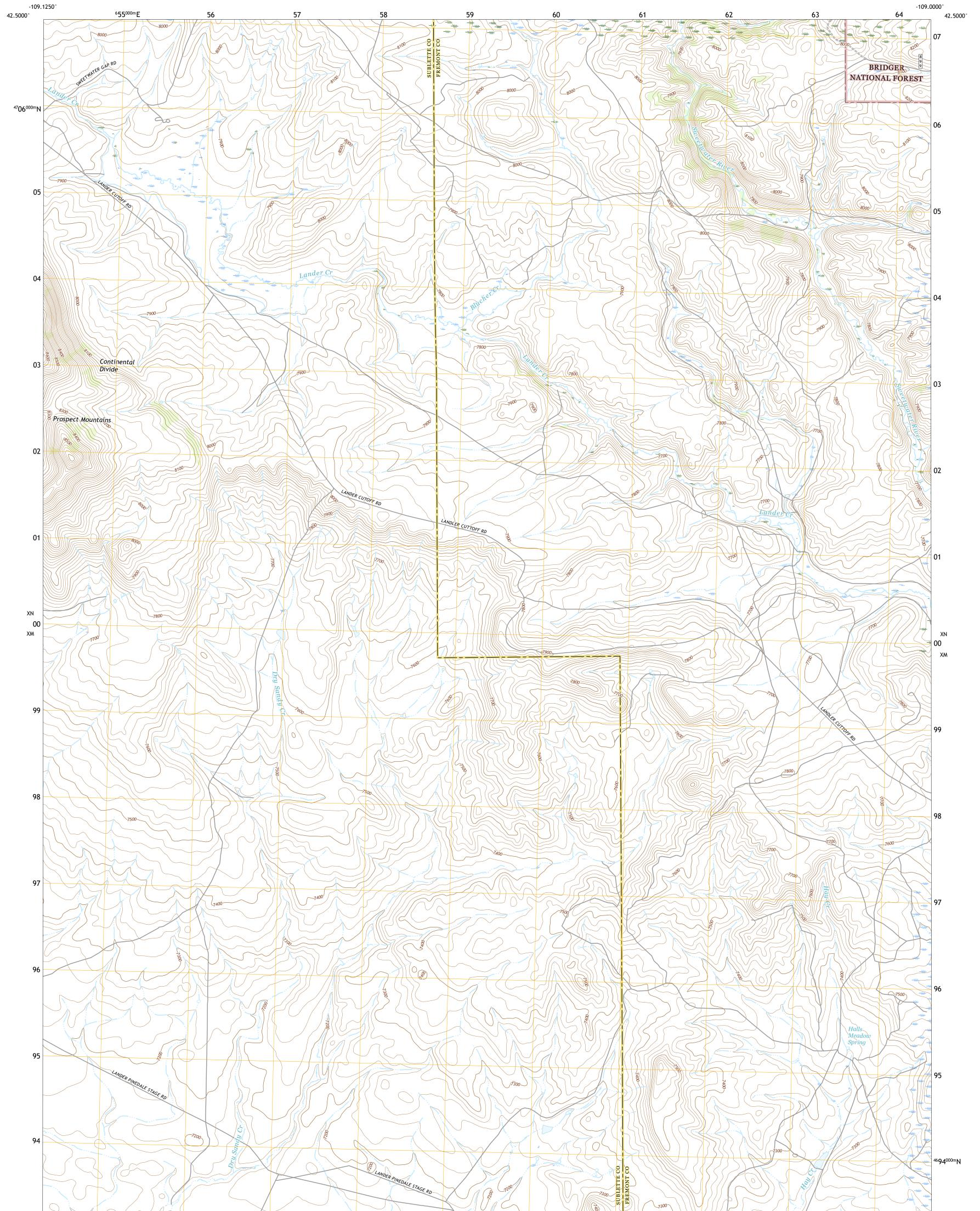


U.S. DEPARTMENT OF THE INTERIOR U.S. GEOLOGICAL SURVEY



CUEST SERVICE

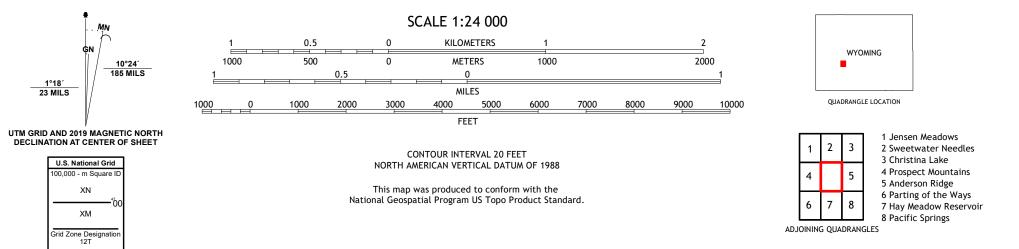
HALLS MEADOW SPRING QUADRANGLE WYOMING 7.5-MINUTE SERIES



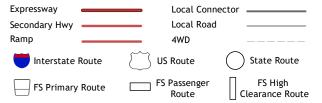


Produced by the United States Geological Survey North American Datum of 1983 (NAD83) World Geodetic System of 1984 (WGS84). Projection and 1 000-meter grid:Universal Transverse Mercator, Zone 12T This map is not a legal document. Boundaries may be generalized for this map scale. Private lands within government reservations may not be shown. Obtain permission before entering private lands.

Imagery......NAIP, August 2017 - January 2018 Roads.....U.S. Census Bureau, 2016 - 2017 Roads within US Forest Service Lands......FSTopo Data with limited Forest Service updates, 2013 Names......GNIS, 1978 - 2013 Hydrography.....National Hydrography Dataset, 2002 - 2020 Contours.....Multiple sources; see metadata file 2017 - 2021 Public Land Survey System......BLM, 2020 Wetlands.....FWS National Wetlands Inventory 1982 - 1983



ROAD CLASSIFICATION



Check with local Forest Service unit for current travel conditions and restrictions.

HALLS MEADOW SPRING, WY

2021