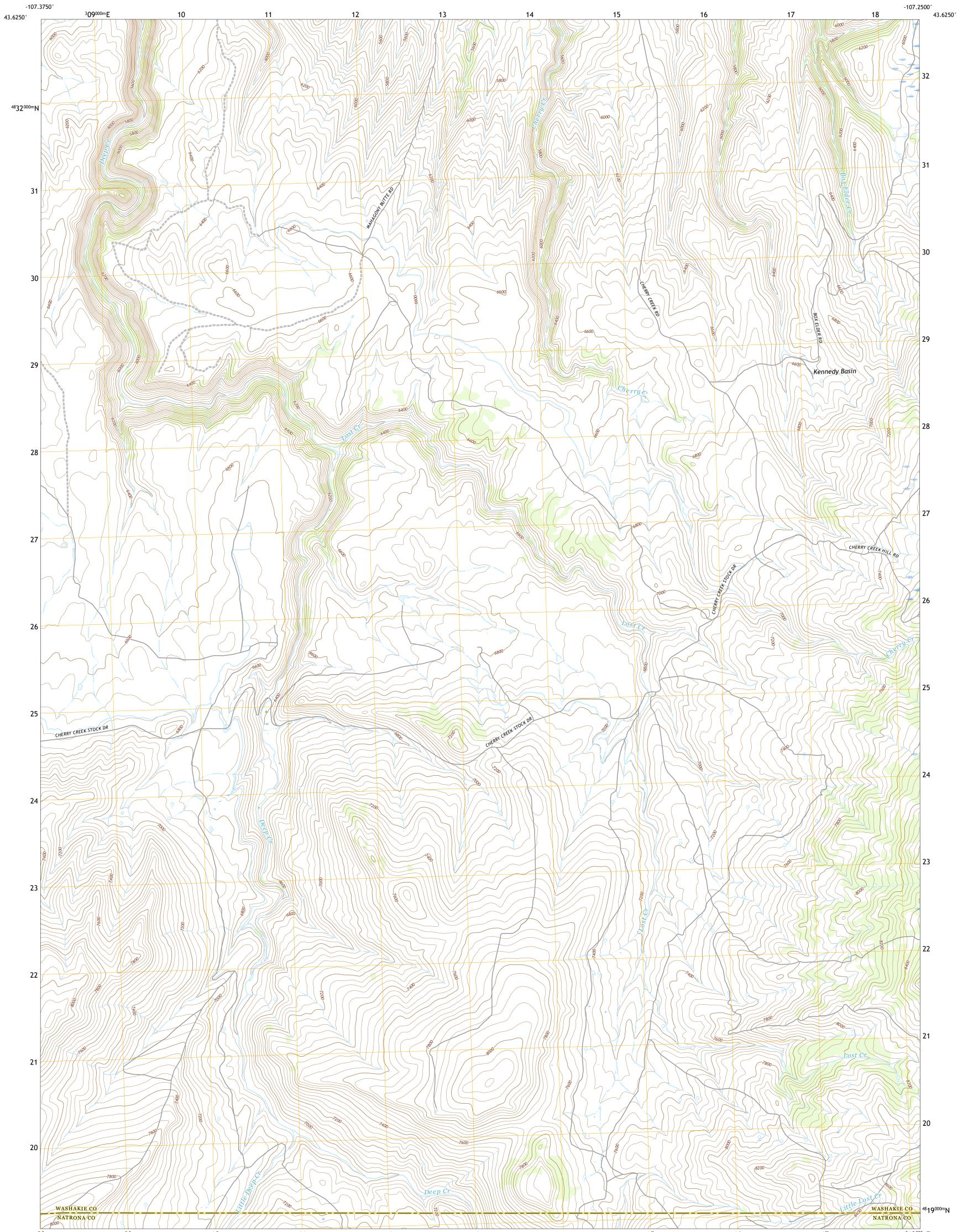
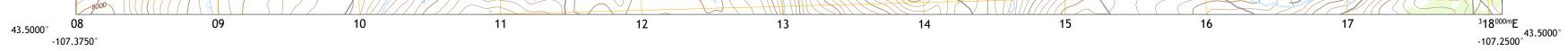


## U.S. DEPARTMENT OF THE INTERIOR U.S. GEOLOGICAL SURVEY



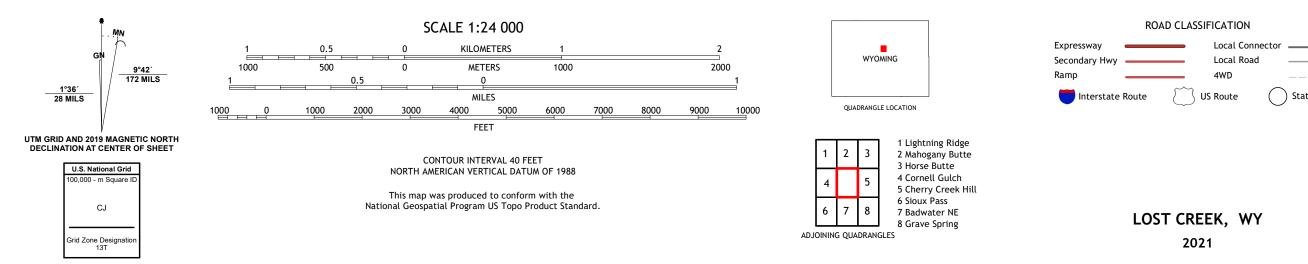
LOST CREEK QUADRANGLE WYOMING 7.5-MINUTE SERIES





**Produced by the United States Geological Survey** North American Datum of 1983 (NAD83) World Geodetic System of 1984 (WGS84). Projection and 1 000-meter grid:Universal Transverse Mercator, Zone 13T This map is not a legal document. Boundaries may be generalized for this map scale. Private lands within government reservations may not be shown. Obtain permission before entering private lands.

Imagery......NAIP, June 2017 - January 2018 Roads.......GNIS, 1979 Hydrography......GNIS, 1979 Hydrography.....National Hydrography Dataset, 2002 - 2020 Contours.....National Elevation Dataset, 2011 Boundaries......Multiple sources; see metadata file 2019 - 2021 Public Land Survey System.......BLM, 2020 Wetlands.....BLM, 2020



State Route