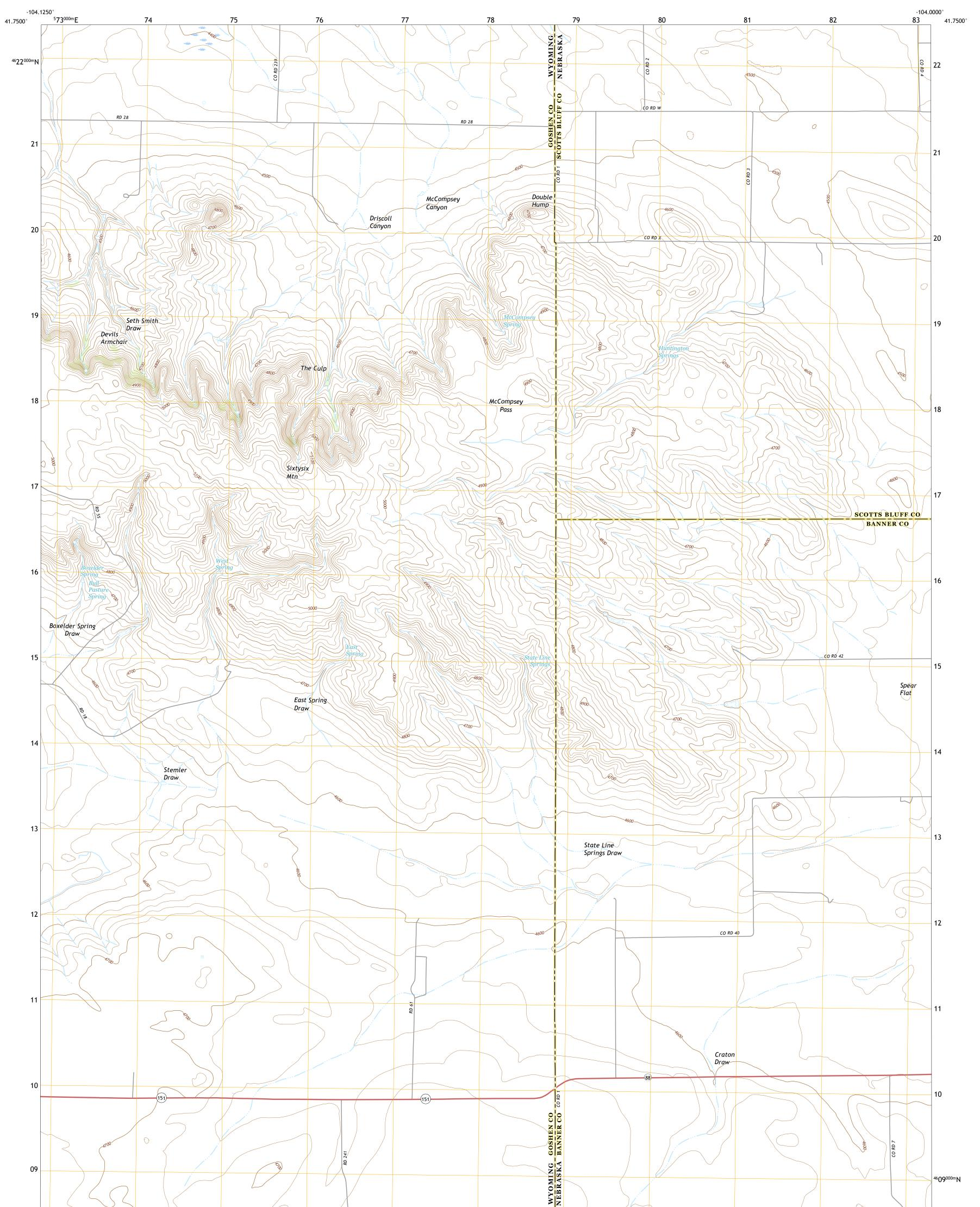
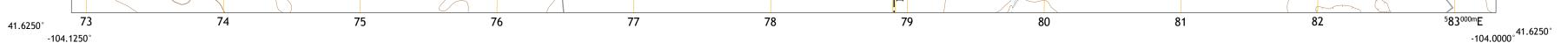


U.S. DEPARTMENT OF THE INTERIOR U.S. GEOLOGICAL SURVEY



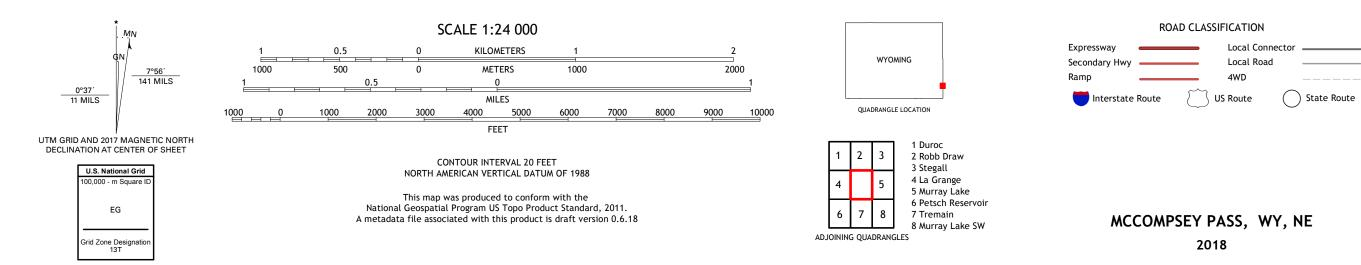
MCCOMPSEY PASS QUADRANGLE WYOMING - NEBRASKA 7.5-MINUTE SERIES





Produced by the United States Geological Survey North American Datum of 1983 (NAD83) World Geodetic System of 1984 (WGS84). Projection and 1 000-meter grid:Universal Transverse Mercator, Zone 13T This map is not a legal document. Boundaries may be generalized for this map scale. Private lands within government reservations may not be shown. Obtain permission before entering private lands.

Imagery......NAIP, August 2015 - October 2016 Roads.......GNIS, 1979 - 2017 Names......GNIS, 1979 - 2017 Hydrography......GNIS, 1979 - 2017 Contours.....National Hydrography Dataset, 2005 - 2016 Contours.....National Elevation Dataset, 2002 - 2008 Boundaries.....Multiple sources; see metadata file 2014 - 2016 Public Land Survey System......BLM, 2017 Wetlands......BLM, 2017



NSN. 7 6 4 3 0 1 6 4 0 5 3 8 6 NGA REF NO. US GSX24 K 2 8 2 7 4