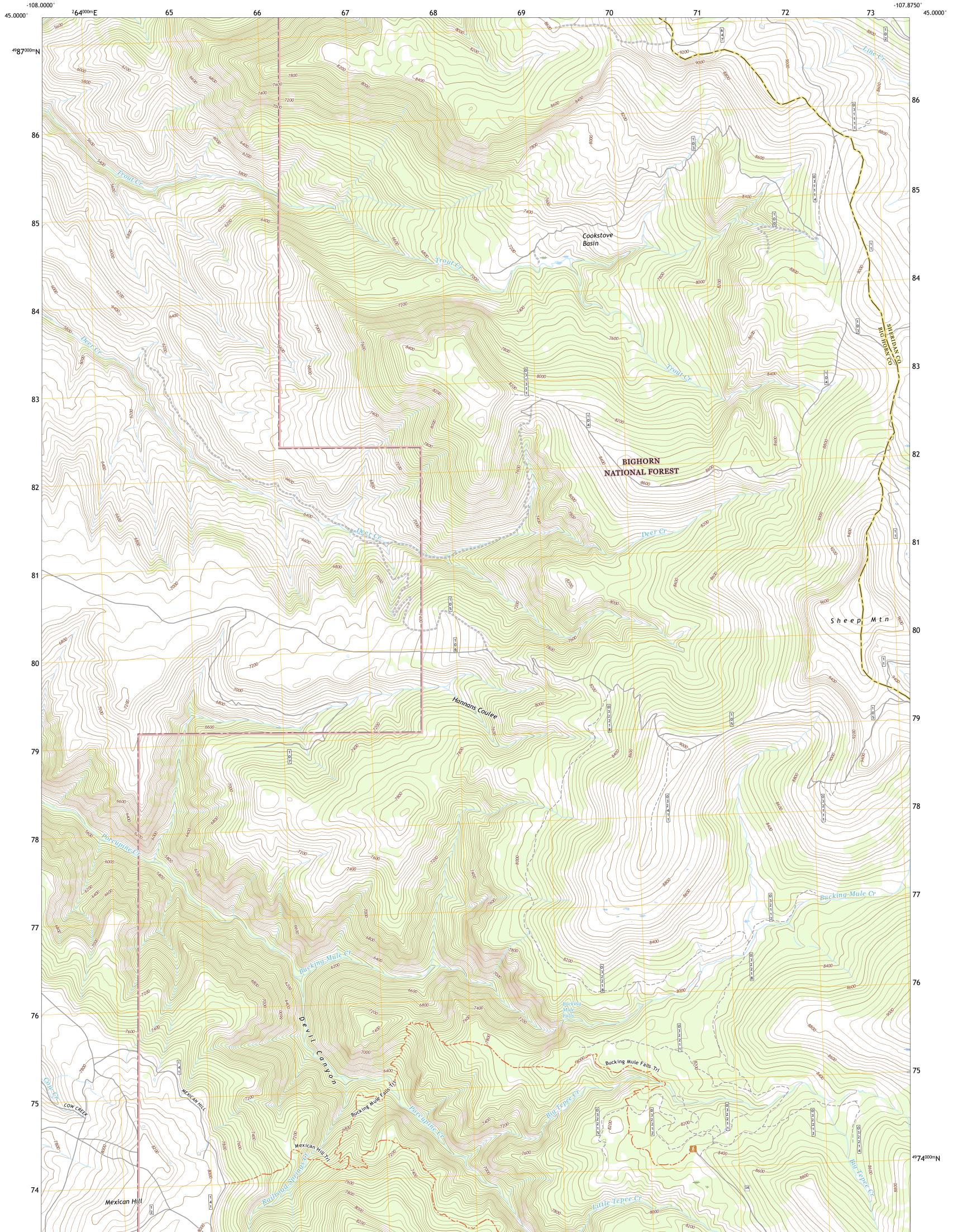
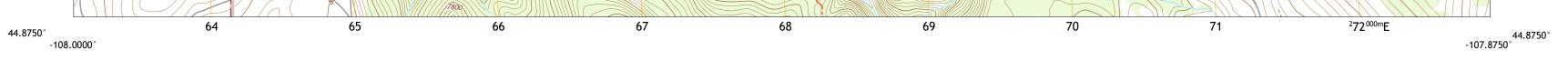


The National Map US Topo

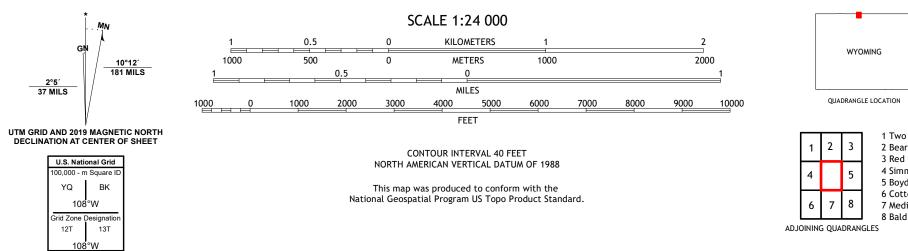
UTS STATE

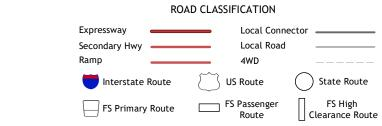
MEXICAN HILL QUADRANGLE WYOMING 7.5-MINUTE SERIES





Produced by the United States Geological Survey North American Datum of 1983 (NAD83) World Geodetic System of 1984 (WGS84). Projection and 1 000-meter grid:Universal Transverse Mercator, Zone 12T\13T This map is not a legal document. Boundaries may be generalized for this map scale. Private lands within government reservations may not be shown. Obtain permission before entering private lands.





1 Two Point

2 Bear Hole 3 Red Springs

4 Simmons Canyon 5 Boyd Ridge 6 Cottonwood Canyon 7 Medicine Wheel

8 Bald Mountain





2021