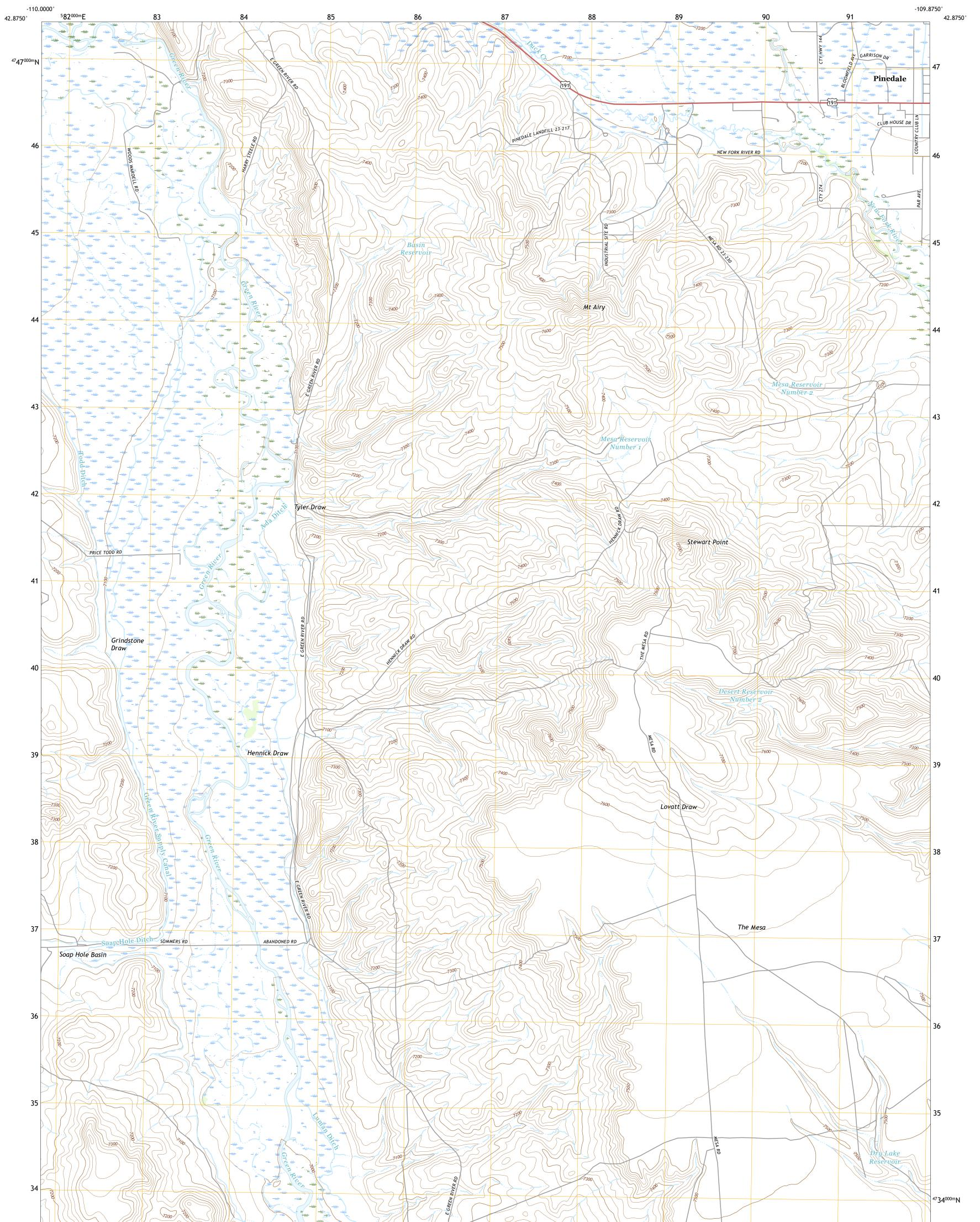
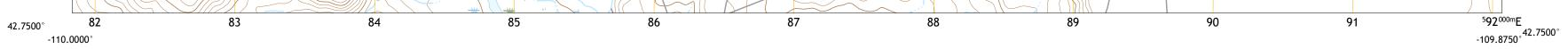


U.S. DEPARTMENT OF THE INTERIOR U.S. GEOLOGICAL SURVEY



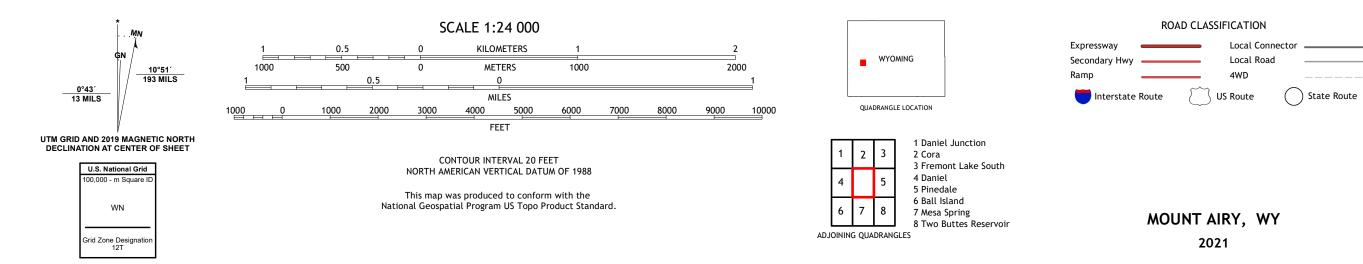
MOUNT AIRY QUADRANGLE WYOMING - SUBLETTE COUNTY 7.5-MINUTE SERIES





Produced by the United States Geological Survey North American Datum of 1983 (NAD83) World Geodetic System of 1984 (WGS84). Projection and 1 000-meter grid:Universal Transverse Mercator, Zone 12T This map is not a legal document. Boundaries may be generalized for this map scale. Private lands within government reservations may not be shown. Obtain permission before entering private lands.

Imagery......NAIP, August 2017 - January 2018 Roads.....U.S. Census Bureau, 2016 - 2017 Names......GNIS, 1979 - 2020 Hydrography......GNIS, 1979 - 2020 Index of the sources of the source



NGA REF NO.U S G S X 2 4 K 3 0 4 4 8