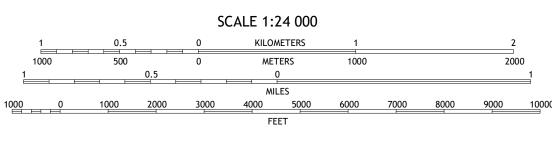
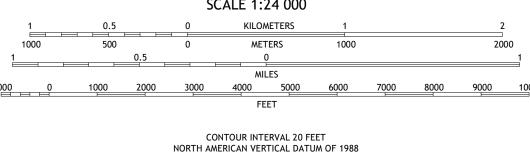



YN BH

108°W





This map was produced to conform with the National Geospatial Program US Topo Product Standard.



ADJOINING QUADRANGLES

4 Shoshoni 5 Squaw Butte NE

6 Fuller Reservoir 7 Haybarn Hill

8 Squaw Butte

