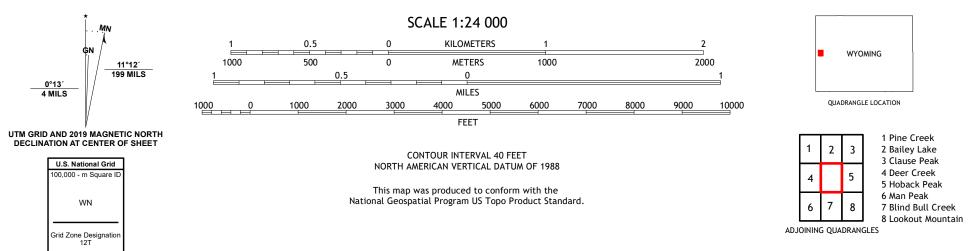




Produced by the United States Geological Survey North American Datum of 1983 (NAD83) World Geodetic System of 1984 (WGS84). Projection and 1 000-meter grid:Universal Transverse Mercator, Zone 12T This map is not a legal document. Boundaries may be generalized for this map scale. Private lands within government reservations may not be shown. Obtain permission before entering private lands.

Imagery......NAIP, October 2017 - January 2018 Roads.....U.S. Census Bureau, Not Available Roads within US Forest Service Lands.......FSTopo Data with limited Forest Service updates, 2013 Names......GNIS, 1979 - 2020 Hydrography.....National Hydrography Dataset, 2001 - 2020 Contours.....Multiple sources; see metadata file 2017 - 2021 Public Land Survey System......BLM, 2020 Wetlands......BLM, 2020



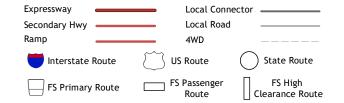
ROAD CLASSIFICATION

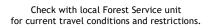
7.5-MINUTE SERIES

30

-110.6250°

43.1250°







2021