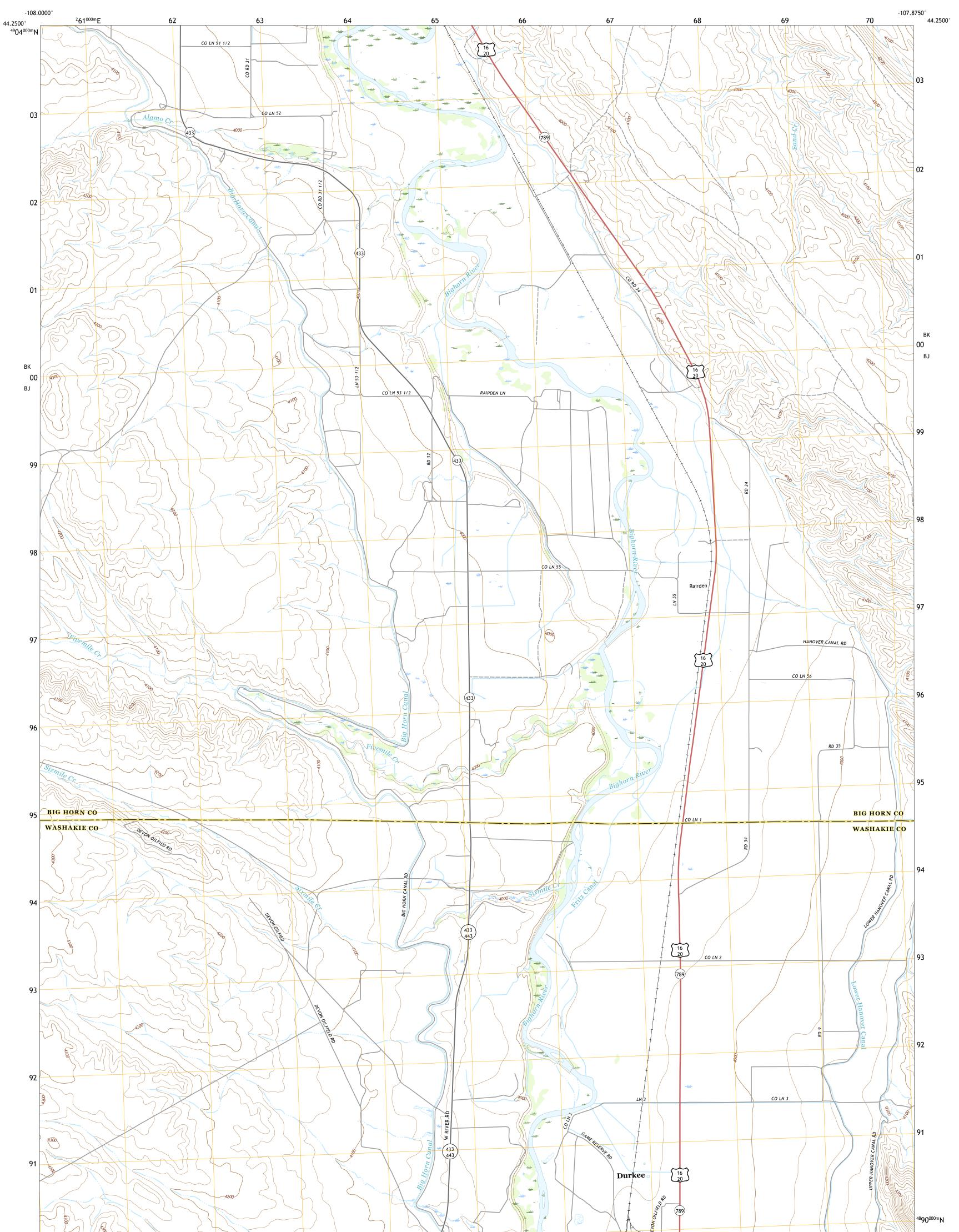
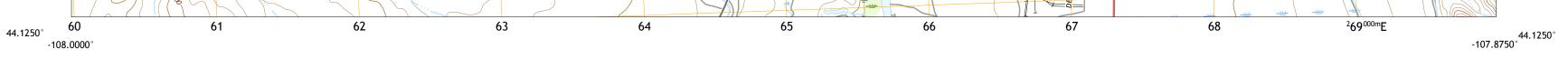


U.S. DEPARTMENT OF THE INTERIOR U.S. GEOLOGICAL SURVEY



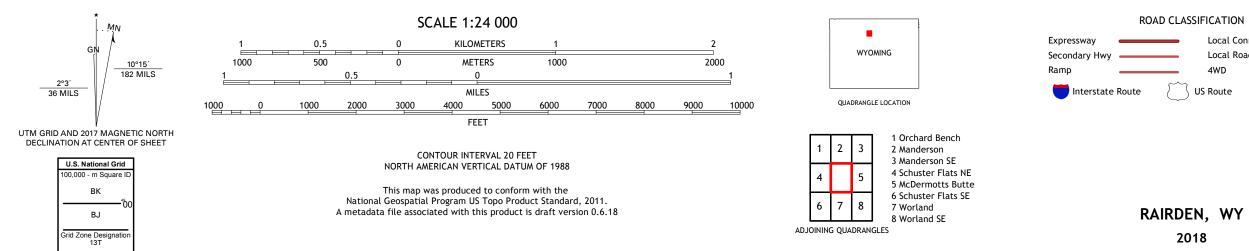
RAIRDEN QUADRANGLE WYOMING 7.5-MINUTE SERIES





Produced by the United States Geological Survey North American Datum of 1983 (NAD83) World Geodetic System of 1984 (WGS84). Projection and 1 000-meter grid:Universal Transverse Mercator, Zone 12T\13T This map is not a legal document. Boundaries may be generalized for this map scale. Private lands within government reservations may not be shown. Obtain permission before entering private lands.

Imagery......NAIP, September 2015 - November 2015Roads......NAIP, September 2015 - November 2015Roads......NationalNames.......GNIS,Hydrography.....NationalHydrography.....NationalBoundaries.....MultipleSources;See metadataFlubicLandSurveySystem......BLM,2017Wetlands......FWSNationalWetlandsInventory1980



NSN. 7643016405688 NGA REF NO. US GSX24K36940

Local Connector

State Route

Local Road

4WD