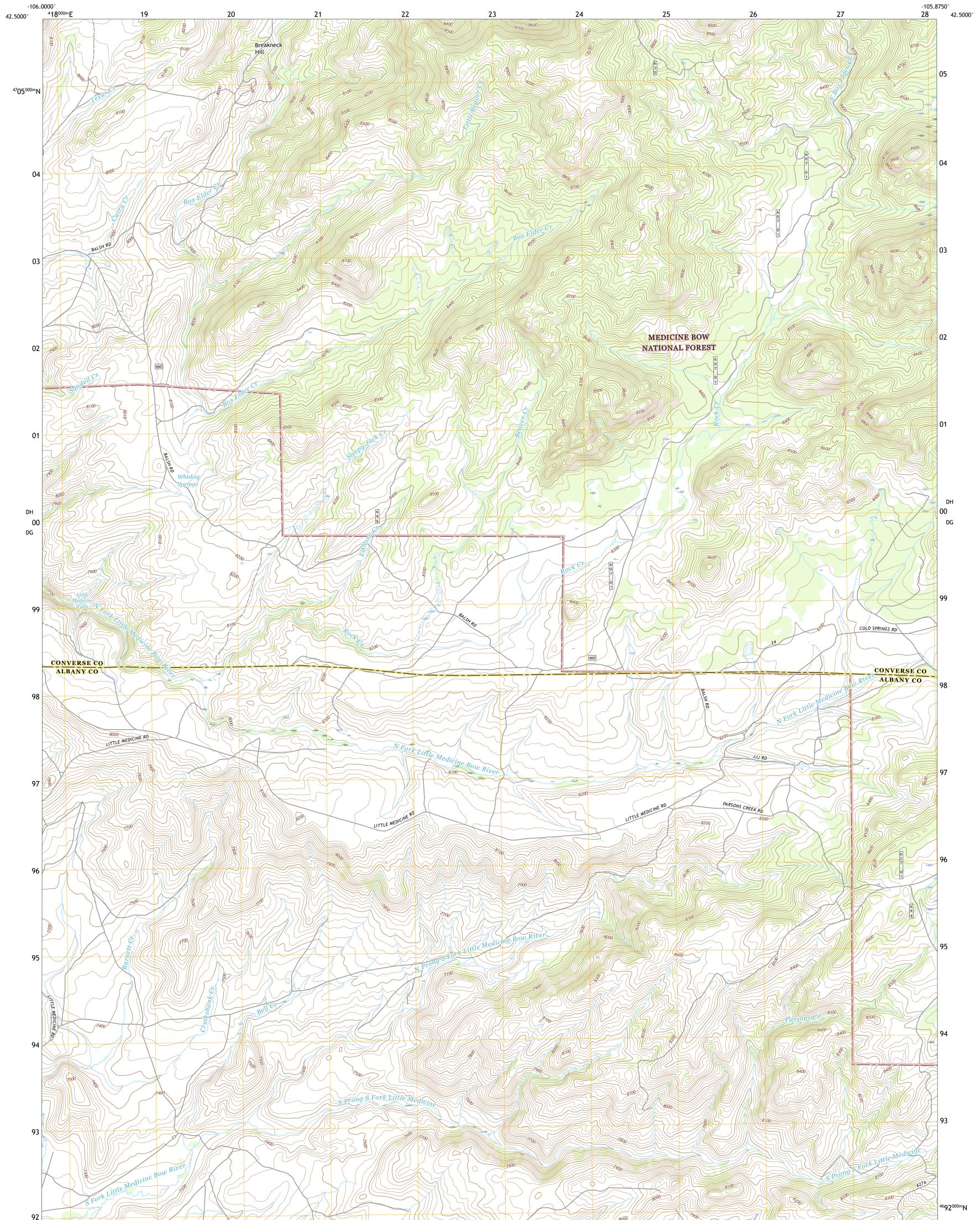
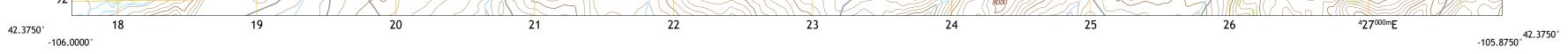




ULS STORES

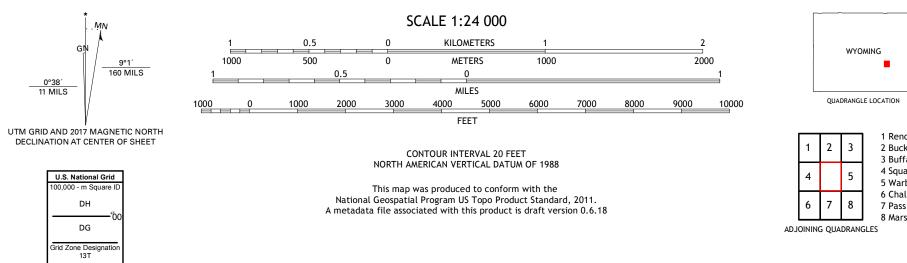
ROCK CREEK QUADRANGLE WYOMING 7.5-MINUTE SERIES

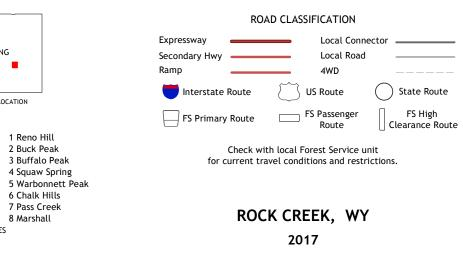




**Produced by the United States Geological Survey** North American Datum of 1983 (NAD83) World Geodetic System of 1984 (WGS84). Projection and 1 000-meter grid:Universal Transverse Mercator, Zone 13T This map is not a legal document. Boundaries may be generalized for this map scale. Private lands within government reservations may not be shown. Obtain permission before entering private lands.

Imagery......NAIP, June 2015 - October 2015 Roads......U.S. Census Bureau, 2017 Roads within US Forest Service Lands.......FSTopo Data with limited Forest Service updates, 2017 Names......GNIS, 1979 - 2011 Hydrography......GNIS, 1979 - 2011 Hydrography.....National Hydrography Dataset, 2004 - 2016 Contours.....Nultiple sources; see metadata file 2017 Public Land Survey System.......BLM, 2017 Wetlands......FWS National Wetlands Inventory 1980 - 1981





1 Reno Hill

2 Buck Peak 3 Buffalo Peak

6 Chalk Hills

7 Pass Creek

8 Marshall

4 Squaw Spring

