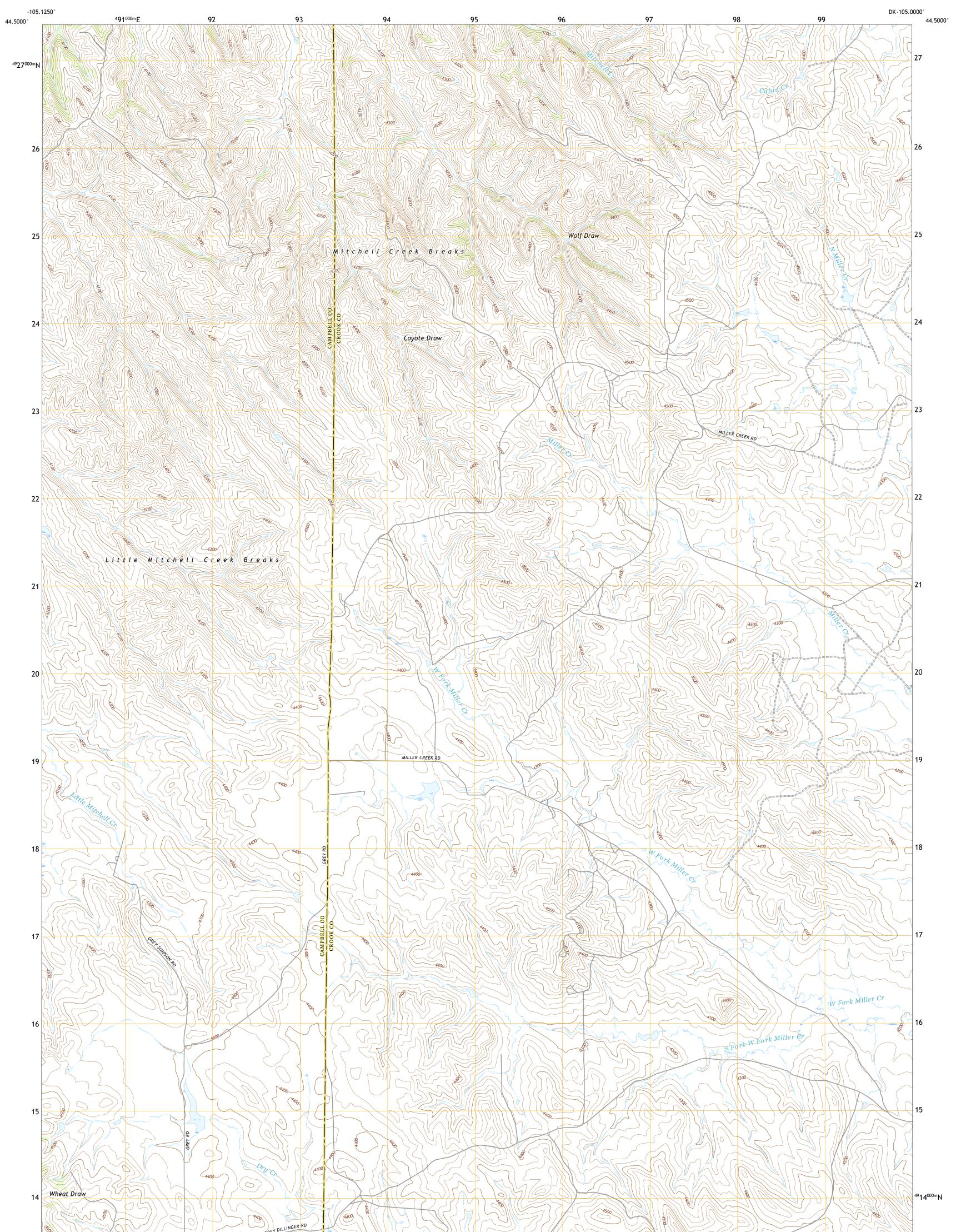
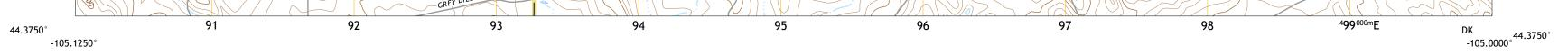




ROZET NE QUADRANGLE WYOMING 7.5-MINUTE SERIES

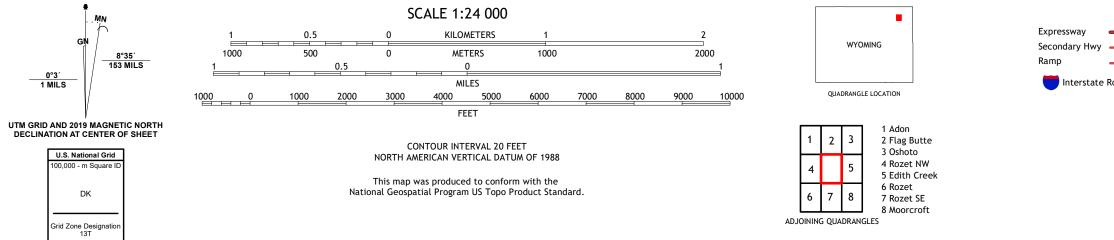




Produced by the United States Geological Survey North American Datum of 1983 (NAD83) World Geodetic System of 1984 (WGS84). Projection and 1 000-meter grid:Universal Transverse Mercator, Zone 13T This map is not a legal document. Boundaries may be generalized for this map scale. Private lands within government reservations may not be shown. Obtain permission before entering private lands.

Imagery......NAIP, July 2017 - October 2017 Roads......GNIS, 1979 - 2019 Hydrography......GNIS, 1979 - 2019 Contours.....National Hydrography Dataset, 2003 - 2019 Contours.....National Elevation Dataset, 2001 Boundaries......Multiple sources; see metadata file 2019 - 2021 Public Land Survey System......BLM, 2020 Wetlands......BLM, 2020

0°3′ 1 MILS





ROZET NE, WY

2021

