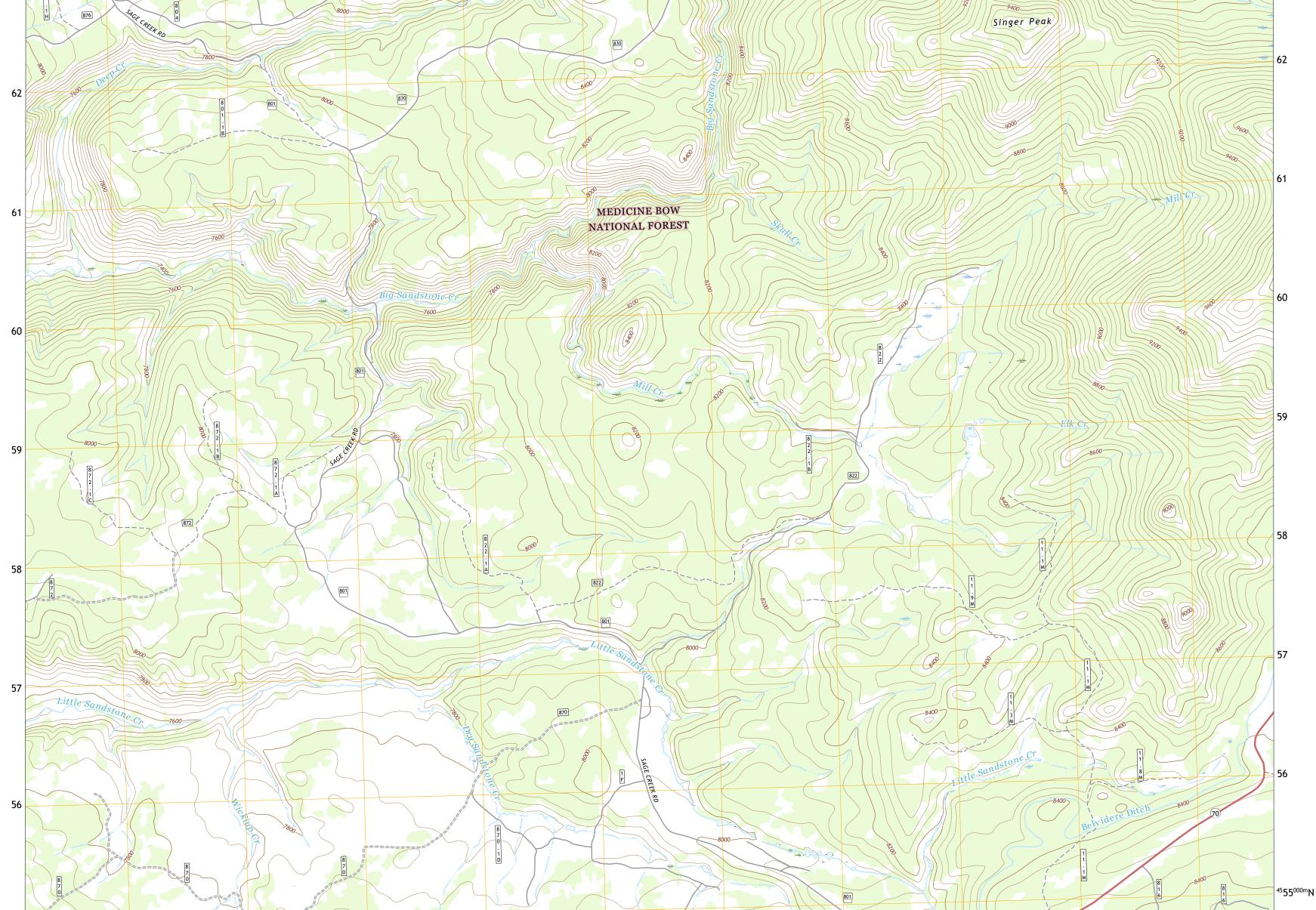


-8600

8200

SINGER PEAK QUADRANGLE WYOMING - CARBON COUNTY

63

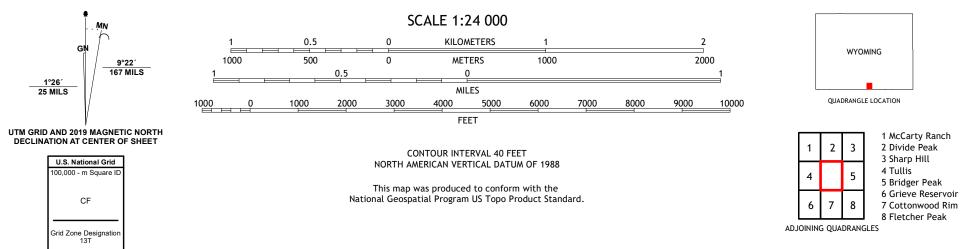


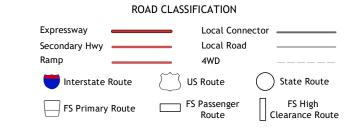


Produced by the United States Geological Survey North American Datum of 1983 (NAD83) World Geodetic System of 1984 (WGS84). Projection and 1 000-meter grid:Universal Transverse Mercator, Zone 13T This map is not a legal document. Boundaries may be generalized for this map scale. Private lands within government reservations may not be shown. Obtain permission before entering private lands.

63

8









2021

NSN. 7 6 4 3 0 1 6 4 0 5 8 9 0 NGA REF NO.U S G S X 2 4 K 4 1 4 7 4