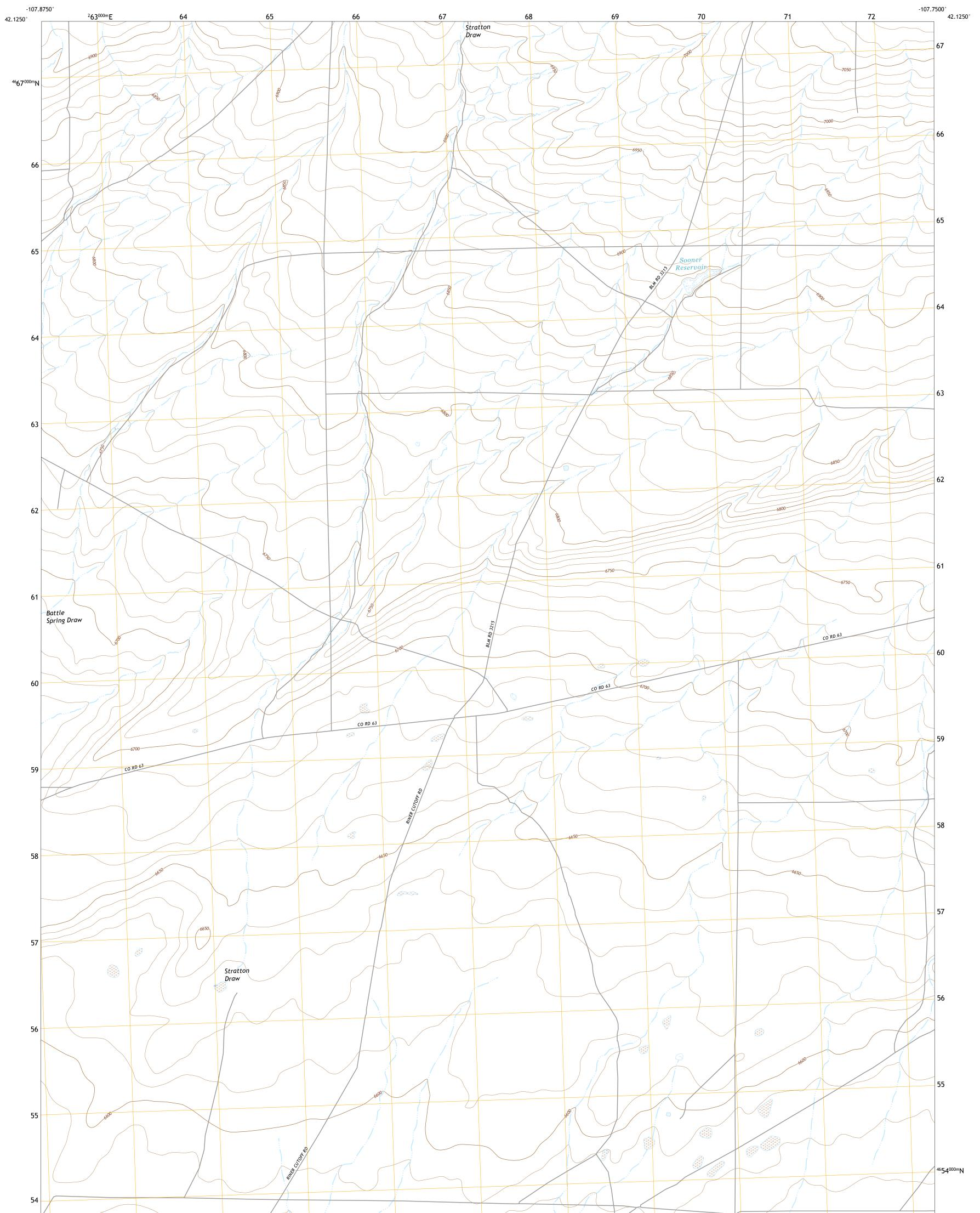
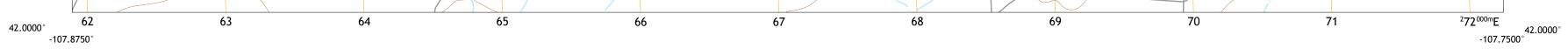




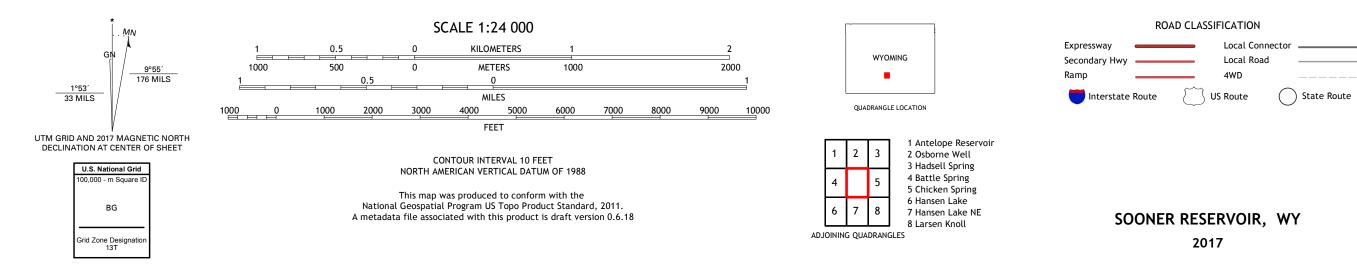
SOONER RESERVOIR QUADRANGLE WYOMING - SWEETWATER COUNTY 7.5-MINUTE SERIES





Produced by the United States Geological Survey North American Datum of 1983 (NAD83) World Geodetic System of 1984 (WGS84). Projection and 1 000-meter grid:Universal Transverse Mercator, Zone 13T This map is not a legal document. Boundaries may be generalized for this map scale. Private lands within government reservations may not be shown. Obtain permission before entering private lands.

Imagery......NAIP, June 2015 - October 2015 Roads......GNIS, Not Available Hydrography......GNIS, Not Available Hydrography.....National Hydrography Dataset, 2004 - 2016 Contours.....National Elevation Dataset, 2009 Boundaries.....Multiple sources; see metadata file 2014 - 2016 Public Land Survey System.......BLM, 2017 Wetlands.....PWS National Wetlands Inventory 1980



## NSN. 7 6 4 3 0 1 6 4 0 5 9 1 0 NGA REF NO. US GS X 2 4 K 4 2 0 9 8