




Produced by the United States Geological Survey
North American Datum of 1983 (NAD83)
World Geodetic System of 1984 (WGS84). Projection and
1 000-meter grid:Universal Transverse Mercator, Zone 12T

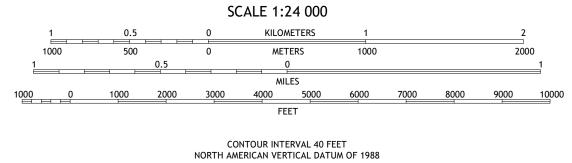
U.S. DEPARTMENT OF THE INTERIOR

U.S. GEOLOGICAL SURVEY

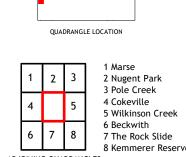


WM

Grid Zone Designation



This map was produced to conform with the National Geospatial Program US Topo Product Standard.



WYOMING

ROAD CLASSIFICATION

US Route

Secondary Hwy -

Interstate Route

Local Road

State Route