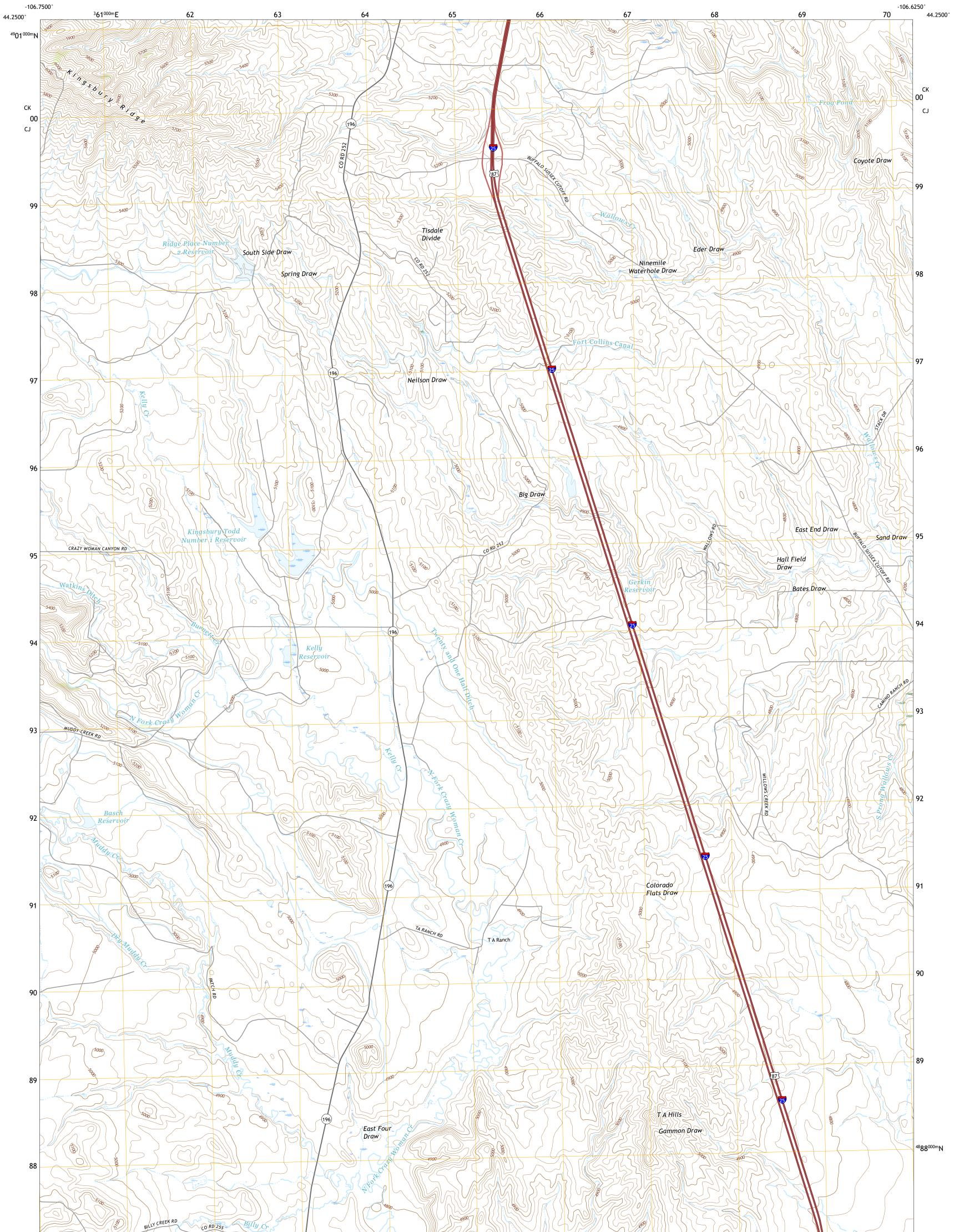
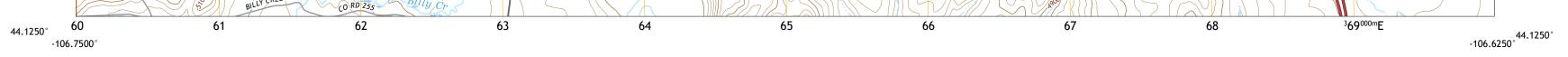


U.S. DEPARTMENT OF THE INTERIOR U.S. GEOLOGICAL SURVEY



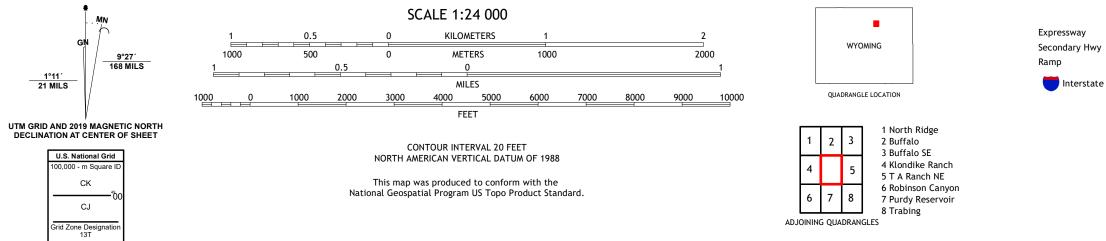
T A RANCH QUADRANGLE WYOMING - JOHNSON COUNTY 7.5-MINUTE SERIES





Produced by the United States Geological Survey North American Datum of 1983 (NAD83) World Geodetic System of 1984 (WGS84). Projection and 1 000-meter grid:Universal Transverse Mercator, Zone 13T This map is not a legal document. Boundaries may be generalized for this map scale. Private lands within government reservations may not be shown. Obtain permission before entering private lands.

1°11′ 21 MILS



ROAD CLASSIFICATION Local Connector _____ Local Road Secondary Hwy 🗕 _____ 4WD US Route State Route lnterstate Route

T A RANCH, WY

2021

