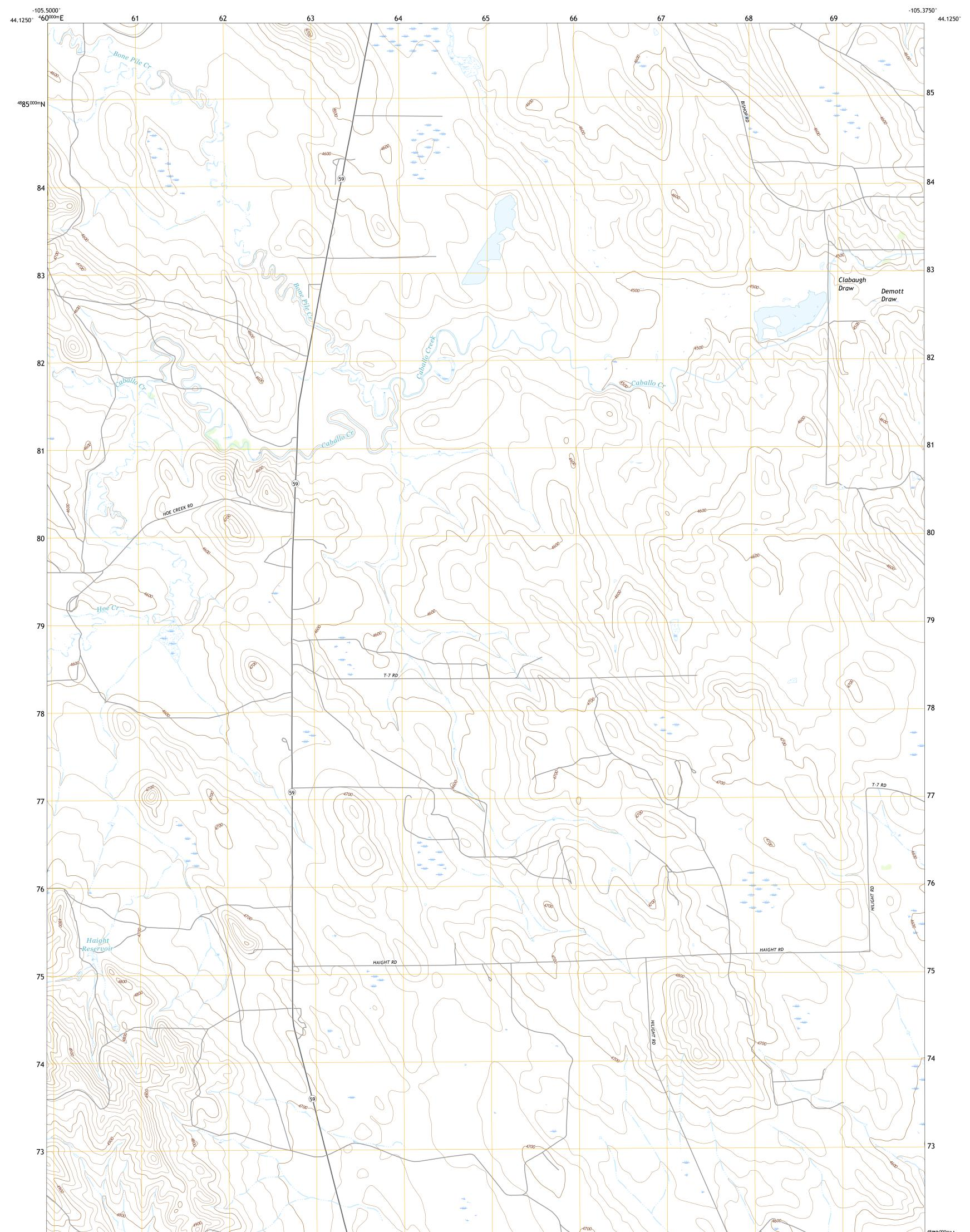



U.S. GEOLOGICAL SURVEY

The National Map US Topo

THE GAP SW QUADRANGLE WYOMING - CAMPBELL COUNTY 7.5-MINUTE SERIES





Produced by the United States Geological Survey North American Datum of 1983 (NAD83) World Geodetic System of 1984 (WGS84). Projection and 1 000-meter grid:Universal Transverse Mercator, Zone 13T This map is not a legal document. Boundaries may be generalized for this map scale. Private lands within government reservations may not be shown. Obtain permission before entering private lands.

 Imagery.
 NAIP, June 2015 - November 2015

 Roads.
 U.S.
 Census
 Bureau,
 2017

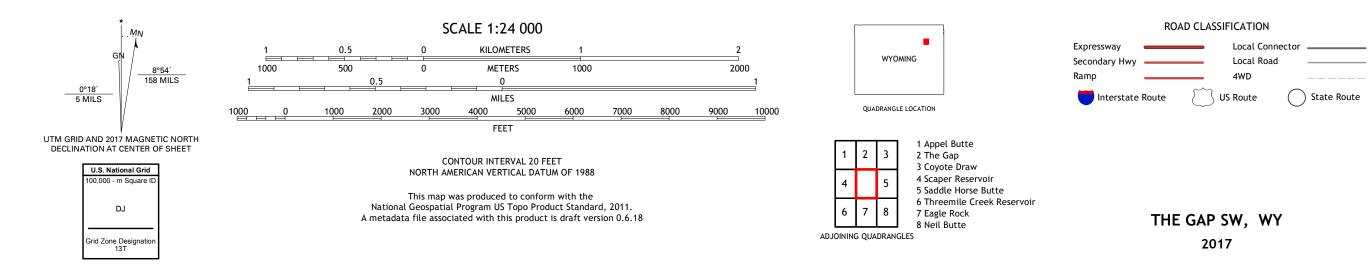
 Names.
GNIS,
 1994

 Hydrography.
 National
 Hydrography
 Dataset,
 2005

 Contours.
Multiple
 sources;
 see
 metadata
 file
 2014 2016

 Public
 Land
 Survey
 System
 BLM,
 2017

 Wetlands.
FWS
 National
 Wetlands
 Inventory
 1980



NSN. 7643016406009 NGA REF NO. USGSX24K44722