
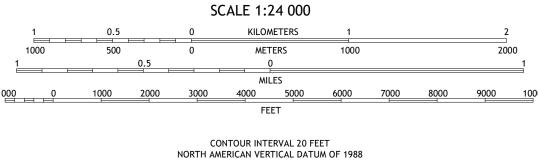


North American Datum of 1983 (NAD83)

World Geodetic System of 1984 (WGS84). Projection and

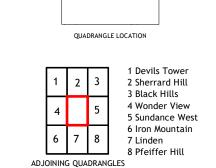


Grid Zone Designation

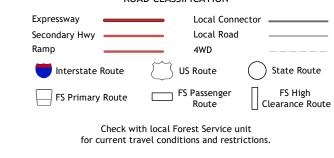


This map was produced to conform with the

National Geospatial Program US Topo Product Standard.



WYOMING



THE ROCKS, WY

2021