


Local Road

State Route

4WD

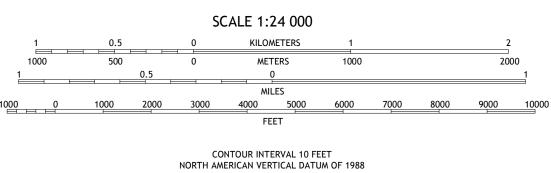
US Route



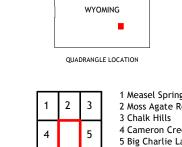
CG

Grid Zone Designation

DG



This map was produced to conform with the National Geospatial Program US Topo Product Standard, 2011. A metadata file associated with this product is draft version 0.6.18



Secondary Hwy —

Interstate Route