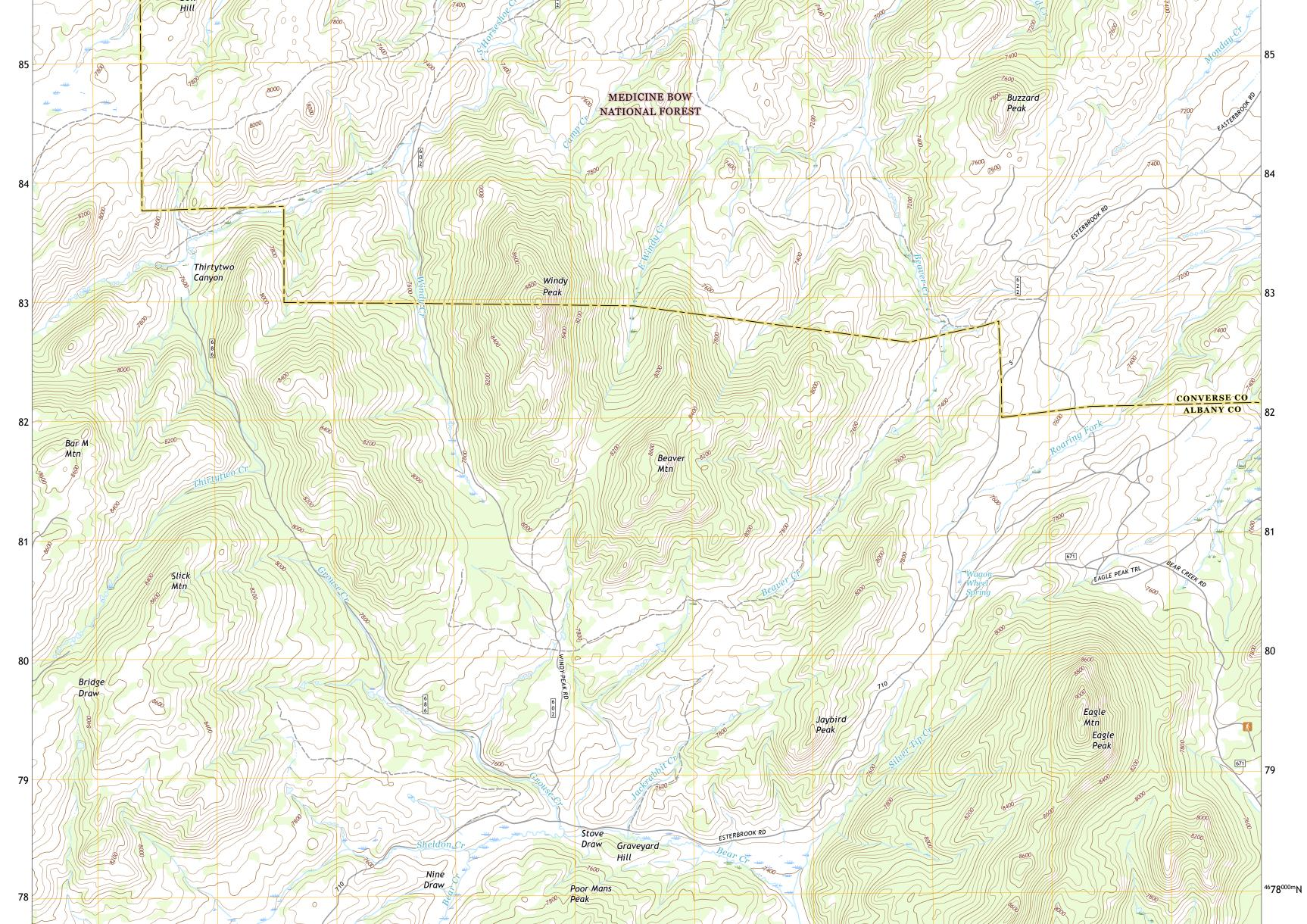


Bell Mtn Pugilist Gulch Bell Butte 86



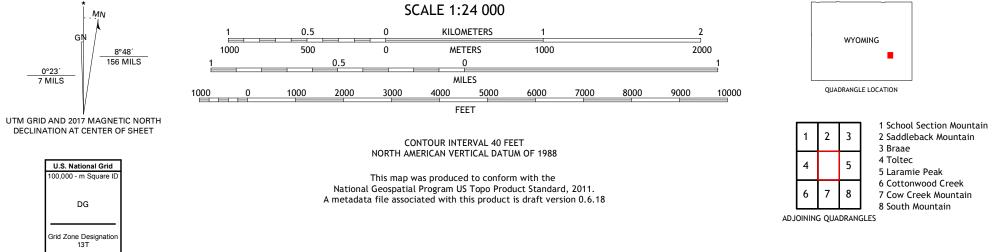



Produced by the United States Geological Survey North American Datum of 1983 (NAD83) World Geodetic System of 1984 (WGS84). Projection and 1 000-meter grid:Universal Transverse Mercator, Zone 13T This map is not a legal document. Boundaries may be generalized for this map scale. Private lands within government reservations may not be shown. Obtain permission before entering private lands.

86

Bell

.....NAIP, July 2015 - October 2015 Imagery.... Roads.....  0°23′ 7 MILS





## NSN. 7 6 4 3 0 1 6 4 0 6 2 3 5 NGA REF NO. US GSX24 K 4 9 4 4 0