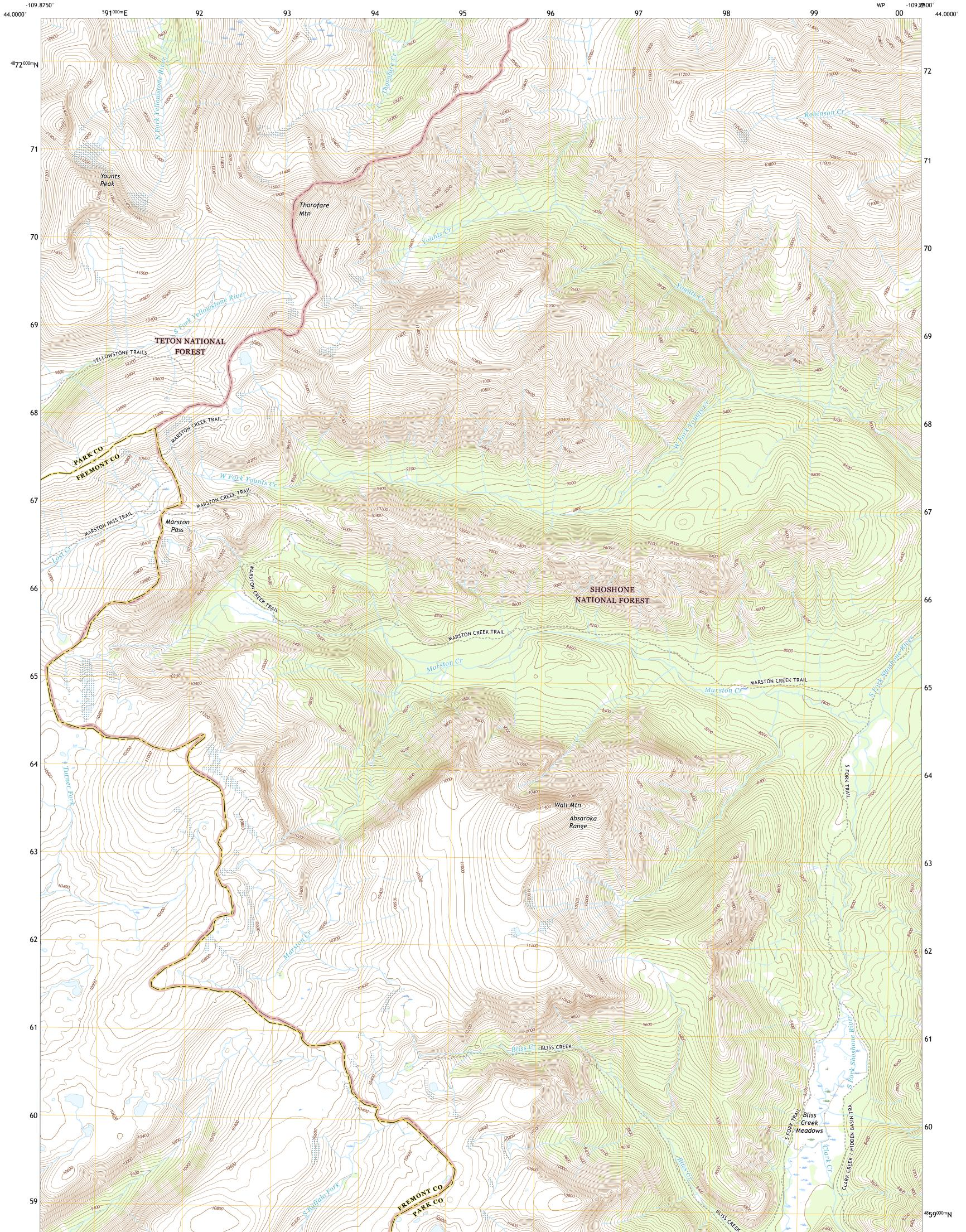


The National Map US Topo

USSEST SEPARCE USSEST

YOUNTS PEAK QUADRANGLE WYOMING 7.5-MINUTE SERIES





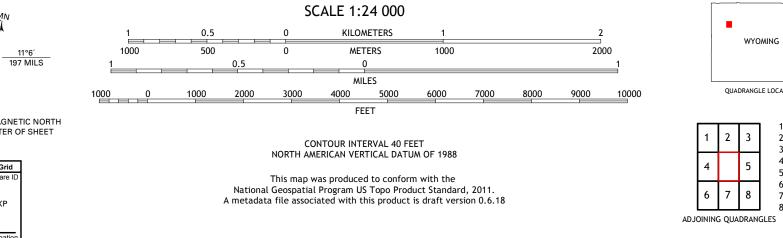
Produced by the United States Geological Survey North American Datum of 1983 (NAD83) World Geodetic System of 1984 (WGS84). Projection and 1 000-meter grid:Universal Transverse Mercator, Zone 12T This map is not a legal document. Boundaries may be generalized for this map scale. Private lands within government reservations may not be shown. Obtain permission before entering private lands.

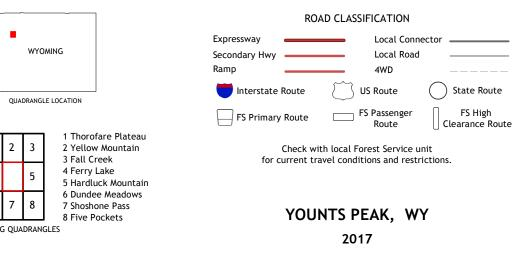
....NAIP, September 2015 - November 2015 Imagery... Roads..... UTM GRID AND 2017 MAGNETIC NORTH DECLINATION AT CENTER OF SHEET U.S. National Grid 00 - m Square WP XP

MN

____0°49′ 15 MILS

Grid Zone Designat 12T





.

2 3

7 8

5

